


CEMETERY INTEREST FORM CULTURAL RESOURCES (PAGE 1 OF 2) SECTION PUBLIC WORKS, ENVIRONMENTAL DIVISION FORT DRUM, NEW YORK FIRST NAME: William MIDDLE NAME: LAST NAME: Cooper MAIDEN NAME: DEATH DATE: BIRTH DATE: DAY: 25 DAY: 8 MONTH: November MONTH: May YEAR: 1801 YEAR: 1871 AGE: YEARS: 69 MONTHS: DAYS: GENDER: Μ 1000 **EPITAPH OR** WILLIAM COOPER / BORN / Nov. SCRIPT: 25, 1801 / DIED / May 8, 1871 / ELVIRA / HIS WIFE / BORN July 25, Map / Marker ID: *COO001* 1802 / DIED April 5, 1889 Individual Plot ID: COO001a GPS (wgs84-18N) lat: N44° 3' 22.478" long: W75° 48' 57.658 Cemetery: Cooper Context: Contiguous **EPITAPH OR** SCRIPT (CONT): **Plot Placement:** In Rows Grade Slope: Positive Exposure: Tree Overhang Plot Accessories: General Comments: MILITARY MARKER -Marker Plot Type: Double Marker Description Headstone Family Plot ID: Family Plot Name: Additional Information: Associated COO002, COO003 Markers, IDs: (for this individual) **References:** COO001b, COO004, COO007a, Associated Individuals, IDs: COO007b (other individuals)



	CEMETERY	INTEREST		
CULTURAL RESOURCES	Form			
SECTION	(Page 1 PUBLIC WORKS, ENVII FORT DRUM	RONMENTAL DIVISION		
FIRST NAME:				
MIDDLE NAME:			- Hall	
LAST NAME:	Cooper			The second second
MAIDEN NAME:			and the second second	ALL
BIRTH DA	TE: DE	EATH DATE:		
DAY:	DAY:		See 4	
MONTH:	Month		E. A.	
YEAR:	YEAR:		ALC: TAL	
	AGE:			
YEARS:	MONTHS:	DAYS:		
GENDER:				
Epitaph or Script:	E. C.		2000	
			Map / Marker ID:	COO002
			Individual Plot ID:	COO002
			GPS (wgs84-18N)	lat: N44° 3' 22.460" long: W75° 48' 57.566
			Cemetery:	Cooper
Epitaph or			Context:	Contiguous
SCRIPT (CONT):			Plot Placement:	In Rows
			Grade Slope:	Positive
			Exposure:	Tree Overhang
			Plot Accessories:	-
			General Comments:	-
MILITARY MARKER	۲ <u>-</u>			
Marker Plot Type:	Single			
Marker Description	n Footstone			
Family Plot ID:	-			
Family Plot Name:			Additional	
Associated Markers, IDs:	COO001, COO003	3	Information:	
(for this individual)			
Associated Individuals, IDs:			References:	
(other individuals)				

(PAGE 2 OF 2)



E	CEMETERY INTEREST		
CULTURAL RESOURCES	Form		
SECTION	(PAGE 1 OF 2)		
	UBLIC WORKS, ENVIRONMENTAL DIVISION FORT DRUM, NEW YORK		
FIRST NAME:			
MIDDLE NAME:		Card Card	
LAST NAME:	Cooper	Julio -	Contract of the
MAIDEN NAME:			
BIRTH DAT	TE: DEATH DATE:		
DAY:	DAY:		
Month:	MONTH:		
YEAR:	YEAR:		
	AGE:		
YEARS:	MONTHS: DAYS:		
Gender:		a the second	
Epitaph or Script:	W. C.	and the	
		Map / Marker ID:	COO003
		Individual Plot ID:	<i>COO003</i>
		GPS (wgs84-18N)	lat: N44° 3' 22.421" long: W75° 48' 57.612
		Cemetery:	Cooper
Epitaph or		Context:	Contiguous
SCRIPT (CONT):		Plot Placement:	In Rows
		Grade Slope:	Positive
		Exposure:	Tree Overhang
		Plot Accessories:	-
		General Comments:	-
MILITARY MARKER	2		
Marker Plot Type:	Single		
Marker Description	Footstone		
Family Plot ID:	-		
Family Plot Name:		Additional	
Associated Markers, IDs:	COO001, COO002	Information:	
(for this individual))		
Associated Individuals, IDs:		References:	
(other individuals)			



	CEMETERY INTEREST	3.00	
CULTURAL RESOURCES	Form		
SECTION	(PAGE 1 OF 2) PUBLIC WORKS, ENVIRONMENTAL DIVISION		1 1 1 1 1 1 1 1 1 1 1 1 1 1 1 1 1 1 1
	FORT DRUM, NEW YORK	120	The second second
FIRST NAME:	Margaret		
MIDDLE NAME:		P	
LAST NAME:	Cooper		
MAIDEN NAME:		14-7	
BIRTH DA		100.00	A Destruction of the second
Day:	DAY: 13	and the	
MONTH:	Month: April	1000	
YEAR:	YEAR: 1862		State of the second
VEADC: 01	AGE:		
YEARS: 21	MONTHS: DAYS:		
Gender:	F		
Epitaph or Script:	MARGARET COOPER / DIED / APR. 13, 1862, / In the 21 year / of her age.		
		Map / Marker ID:	COO004
		Individual Plot ID:	COO004
		GPS (wgs84-18N)	lat: N44° 3' 22.425" long: W75° 48' 57.710
		Cemetery:	Cooper
Epitaph or		Context:	Contiguous
SCRIPT (CONT):		Plot Placement:	In Rows
		Grade Slope:	Positive
		Exposure:	Tree Overhang
		Plot Accessories:	-
		General Comments:	-
MILITARY MARKER			
Marker Plot Type:			
Marker Description	n Headstone		
Family Plot ID:	-		
Family Plot Name:		Additional Information:	
Associated Markers, IDs:	COO005	information:	
(for this individual			
Associated Individuals, IDs:	COO001a, COO001b, COO007a, COO007b	References:	
(other individuals)			



	Семети	ERY INTER	EST		
CULTURAL RESOURCES		Form			
SECTION F	UBLIC WORKS,	age 1 of 2) Environmental drum, new york			
FIRST NAME:	FORT	DRUWI, NEW TORK			
Middle Name:					
LAST NAME:	Cooper			S Jow	RAY CONTRACTOR
MAIDEN NAME:					
BIRTH DAT	TE:	DEATH DATE:		· · · · · · · · · · · · · · · · · · ·	A CALLER CONTRACTOR
DAY:	Γ	DAY:			
MONTH:	M	ONTH:			
YEAR:	Y	EAR:		1 March 1	
	AGE:			- And the second	
YEARS:	MONTHS:	DAYS:			
GENDER:					
Epitaph or Script:	M.C.				the state of the second
				Map / Marker ID:	COO005
				Individual Plot ID:	COO005
				GPS (wgs84-18N)	lat: N44° 3' 22.385" long: W75° 48' 57.649
				Cemetery:	Cooper
Epitaph or				Context:	Contiguous
SCRIPT (CONT):				Plot Placement:	In Rows
				Grade Slope:	Positive
				Exposure:	Tree Overhang
				Plot Accessories:	-
N 4				General Comments:	-
MILITARY MARKER					
Marker Plot Type:	Single				
Marker Description	1 Footstone				
Family Plot ID:	-				
Family Plot Name:				Additional Information:	
Associated Markers, IDs:	COO004			information.	
(for this individual))				
Associated Individuals, IDs: (other individuals)				References:	


COO005 Marker ID:

(PAGE 2 OF 2)





	CEMETERY INTEREST		
CULTURAL RESOURCES	Form		
SECTION P	(Page 1 of 2) UBLIC WORKS, ENVIRONMENTAL DIVISION FORT DRUM, NEW YORK		
FIRST NAME: ((Unknown)		
MIDDLE NAME:		North Control of the	
LAST NAME: ((Unknown)		and the second second
MAIDEN NAME:			
BIRTH DAT	TE: DEATH DATE:		
DAY:	DAY:	and and are	
Month:	Month:	and the super	
YEAR:	YEAR:		
	AGE:	Contraction of the	and the second s
YEARS:	MONTHS: DAYS:		10/
Gender:		1	1
Epitaph or Script:	(none)		
		Map / Marker ID:	<i>COO006</i>
		Individual Plot ID:	<i>COO006</i>
		GPS (wgs84-18N)	lat: N44° 3' 22.373" long: W75° 48' 57.762
		Cemetery:	Cooper
Epitaph or		Context:	Contiguous
SCRIPT (CONT):		Plot Placement:	In Rows
		Grade Slope:	Positive
		Exposure:	Tree Overhang
		Plot Accessories:	-
		General Comments:	Possibly moved stone from retaining wall, or headstone for COO007
MILITARY MARKER			
Marker Plot Type:	(Unknown)		
Marker Description	(Unknown)		
Family Plot ID:	-		
Family Plot Name:		Additional Information:	
Associated Markers, IDs:	-		
(for this individual)			
Associated Individuals, IDs:		References:	
(other individuals)			



CULTURAL RESOURCES FORM	
(PAGE 1 OF 2) PUBLIC WORKS, ENVIRONMENTAL DIVISION FORT DRUM, NEW YORK	
FIRST NAME: Margaret	a - 1923
MIDDLE NAME:	
LAST NAME: Cooper	a flir on
MAIDEN NAME:	
BIRTH DATE: DEATH DATE:	
DAY: 10	2
MONTH: MONTH: September	
YEAR: YEAR: 1853	
AGE:	
YEARS: 82 MONTHS: DAYS:	
GENDER: F	
EPITAPH OR SCRIPT: Wm. COOPER / DIED / JAN. 19, 1851 / IN HIS 80 YR. / MARGARET / his wife died / Sept. 10, 1853 / In HER 82	
YR. Map / Marker ID: COO007	
Individual Plot ID: COO007b	
GPS (wgs84-18N) lat: N44° 3' 22.354" long: W75° 4	48' 57.785
Cemetery: Cooper	
EPITAPH OR Context: Contiguous	
SCRIPT (CONT): Plot Placement: In Rows	
Grade Slope: Positive	
Exposure: Tree Overhang	
Plot Accessories: -	
General Comments: Obelisk only	
MILITARY MARKER -	
Marker Plot Type: (Unknown)	
Marker Description Pedestal with Obelisk	
Family Plot ID: -	
Family Plot Name: Additional Associated Information:	
Associated - Markers, IDs:	
(for this individual)	
Associated Individuals, IDs: COO007a, COO001a, COO001b, (other individuals)	

CEMETERY INTEREST FORM (PAGE 2 OF 2)


Marker ID: COO007

Margaret

Cooper







CULTURAL RESOURCES	Cemetery Interest Form		
SECTION	(PAGE 1 OF 2) PUBLIC WORKS, ENVIRONMENTAL DIVISION FORT DRUM, NEW YORK	t and the second se	
FIRST NAME:	William		
MIDDLE NAME:			
LAST NAME:	Cooper		
MAIDEN NAME:	•		
Birth Da	TE: DEATH DATE:	1	SALE SALE
DAY:	DAY: 19		The second se
Month:	MONTH: January		
YEAR:	YEAR: 1851		
	AGE:	the second	
YEARS: 80	MONTHS: DAYS:	and the second	
GENDER:	М		
Epitaph or Script:	Wm. COOPER / DIED / JAN. 19, 1851 / IN HIS 80 YR. / MARGARET / his wife diad / Sent 10, 1852 / In HER 82		
	wife died / Sept. 10, 1853 / In HER 82 YR.	Map / Marker ID:	<i>COO007</i>
		Individual Plot ID:	COO007a
		GPS (wgs84-18N)	lat: N44° 3' 22.354" long: W75° 48' 57.785
		Cemetery:	Cooper
Epitaph or		Context:	Contiguous
SCRIPT (CONT):		Plot Placement:	In Rows
		Grade Slope:	Positive
		Exposure:	Tree Overhang
		Plot Accessories:	-
		General Comments:	Obelisk only
MILITARY MARKEI			
Marker Plot Type:	(Unknown)		
-	Pedestal with Obelisk		
Family Plot ID:	-		
Family Plot Name		Additional Information:	
Associated Markers, IDs:	-	information:	
(for this individual			
Associated Individuals, IDs: (other individuals)	COO007b, COO001a, COO001b, COO004	References:	

CEMETERY INTEREST FORM (PAGE 2 OF 2)


Marker ID: COO007

William

Cooper







	CEMETERY INTEREST		
CULTURAL RESOURCES	Form		
SECTION	(PAGE 1 OF 2) PUBLIC WORKS, ENVIRONMENTAL DIVISION FORT DRUM, NEW YORK	I	
FIRST NAME:	(Unknown)		
MIDDLE NAME:		- Aller	A Real Property
LAST NAME:	(Unknown)	- 7 · · ·	
MAIDEN NAME:			1701 1901
BIRTH DA	TE: DEATH DATE:		A AND A A A A A A A A A A A A A A A A A
DAY:	DAY:		
Month:	Month:		
YEAR:	YEAR:	The second second	
	AGE:	Para P	THE LEADER
YEARS:	MONTHS: DAYS:	Will Prove and	the second s
Gender:			
Epitaph or Script:	(none)		
		Map / Marker ID:	COO008
		Individual Plot ID:	<i>COO008</i>
		GPS (wgs84-18N)	lat: N44° 3' 22.333" long: W75° 48' 57.805
		Cemetery:	Cooper
Epitaph or		Context:	Contiguous
SCRIPT (CONT):		Plot Placement:	In Rows
		Grade Slope:	Positive
		Exposure:	Tree Overhang
		Plot Accessories:	-
		General Comments:	Possible foundation or base for COO007
MILITARY MARKER	-		
Marker Plot Type:	(Unknown)		
Marker Description	n Foundation		
Family Plot ID:	-]	
Family Plot Name:		Additional	
Associated Markers, IDs:	-	Information:	
(for this individual			
Associated Individuals, IDs: (other individuals)		References:	
(other murviduals)			

