

CEMETERY INTEREST

国	FORT DRUM, NEW YORK				XAL	外似人的一种人们的一种
FIRST NAME:	(Daughter)				\\\\\\\\\\\\\\\\\\\\\\\\\\\\\\\\\\\\\\	MANAGER STATES
MIDDLE NAME:						
LAST NAME:	Bacon					
MAIDEN NAME:						THE PROPERTY OF THE PARTY OF TH
BIRTH DAT	TE:	DEA	ATH DATE:			THE REPORT OF THE PARTY OF THE
DAY:		DAY:	27			SA COUNTY OF
MONTH:	MC	ONTH:	April			No Minchellyn H. I. T. Com
YEAR:	Yı	EAR:	1843			AV
	AGE:					
YEARS:	MONTHS:		Days:			ALCOHOLD THE STATE OF THE STATE
GENDER:	F					
EPITAPH OR SCRIPT:	BACON / die		man & Sarah / ril 27 / 1843 /			
	(illegible)				Map / Marker ID:	FUL001
					Individual Plot ID:	FUL001b
					GPS (wgs84-18N)	lat: N44° 12' 59.138 long: W75° 32' 38.100
					Cemetery:	Fuller Road, Freeman, Bacon
Epitaph or					Context:	Isolated
SCRIPT (CONT):					Plot Placement:	Random
					Grade Slope:	None
					Exposure:	Encroaching Vegetation
					Plot Accessories:	-
					General Comments:	(possible aditional buried script)
Military Markef						
Marker Plot Type:	Double					
Marker Description	Headstone					
Family Plot ID:	-					
Family Plot Name:					Additional Information:	
Associated Markers, IDs:	FUL002				miormation:	
for this individual)					
Associated Individuals, IDs:	FUL001a				References:	
(other individuals)						

Marker ID: FUL001

(Page 2 of 2)

(Daughter)	PUBLIC WORKS ENVIRONMENTAL DIVISIO
Bacon	FORT DRUM, NEW YORK







CEMETERY INTEREST

国	FOR	T DRUM,	NEW YORK	XALA	增加 化分析,因認識的為多
FIRST NAME:	(Son)				
MIDDLE NAME:					
LAST NAME:	Bacon			N.	
MAIDEN NAME:					The state of the s
BIRTH DA	TE:	DE	ATH DATE:		THE WORLD
DAY:		Day:	27		A COUNTY OF THE SECOND
MONTH:	N	Month:	April		Marchally H. Z. Z. Colon
YEAR:		YEAR:	1843		Alana de Santa de La Carta de
	AGE:				
YEARS:	MONTHS	5:	Days:		No. 24 Williams
GENDER:	M				
EPITAPH OR SCRIPT:	BACON /	died Ap	man & Sarah / ril 27 / 1843 /		
	(illegible) .	••		Map / Marker ID:	FUL001
				Individual Plot ID:	FUL001a
				GPS (wgs84-18N)	lat: N44° 12' 59.138 long: W75° 32' 38.100
				Cemetery:	Fuller Road, Freeman, Bacon
Epitaph or				Context:	Isolated
SCRIPT (CONT):				Plot Placement:	Random
				Grade Slope:	None
				Exposure:	Encroaching Vegetation
				Plot Accessories:	_
				General Comments:	(possible aditional buried script)
MILITARY MARKER					
Marker Plot Type:	Double				
Marker Description	n Headstone				
Family Plot ID:	-				
Family Plot Name:				Additional Information:	
Associated Markers, IDs:	FUL002	FUL002		miorination;	
for this individual)				
Associated Individuals, IDs:	FUL001b			References:	
(other individuals)					

		<u> </u>
Marker ID:	FUL001	(Page 2 of 2)

(Son)	
Bacon	








(Page 1 of 2)

E COLE	PUBLIC WORKS, ENVIRONMENTAL DIVISION FORT DRUM, NEW YORK	1					
FIRST NAME:							
MIDDLE NAME:		· 44.5					
LAST NAME:	Bacon						
MAIDEN NAME:							
BIRTH DAT	TE: DEATH DATE:	147					
DAY:	DAY:						
MONTH:	MONTH:						
YEAR:	YEAR:						
	AGE:						
YEARS:	MONTHS: DAYS:						
GENDER:		夏沙					
EPITAPH OR SCRIPT:	(none / illegible)						
		Map / Marker ID:	FUL002				
		Individual Plot ID:	FUL002				
		GPS (wgs84-18N) lat: N44° 12' 59.094 long: W75° 32' 38.041					
		Cemetery:	Fuller Road, Freeman, Bacon				
Epitaph or		Context:	Isolated				
SCRIPT (CONT):		Plot Placement:	Random				
		Grade Slope:	None				
		Exposure: Encroaching Vegetation					
		Plot Accessories:	-				
		General Comments:	-				
Military Markef	? _						
Marker Plot Type:	Double						
Marker Description	Footstone						
Family Plot ID:	-						
Family Plot Name:		Additional					
Associated Markers, IDs:	FUL001	Information:					
(for this individual							
Associated Individuals, IDs:		References:					
(other individuals)							

Marker ID: FUL002 (Page 2 of 2)

> PUBLIC WORKS ENVIRONMENTAL DIVISION FORT DRUM, NEW YORK







(Page 1 of 2)


	HILINI THE	PUBLIO	JBLIC WORKS, ENVIRONMENTAL DIVISION FORT DRUM, NEW YORK									
FIRST NAM	E:	Noal	1									
MIDDLE NA	ME:											
LAST NAME	Ξ:	Nort	h									
MAIDEN NA	ME:											
BIRT	TH DA	TE:		DE.	ATH DATE.	•						
DAY:				Day:	10		100 miles					
MONTH:				Month:	February							
YEAR:				YEAR:	1857							
			AGE:									
YEARS:	83	M	IONTH	S:	Days:			TOTOTO CO				
GENDER:		M										
Epitaph or Script:				ORTH / 1 E. 83 y'rs.	DIED / Fel	o. 10,		To some				
							Map / Marker ID:	FUL003				
							Individual Plot ID:	FUL003				
							GPS (wgs84-18N) lat: N44° 12' 58.476 long: W75° 32'					
							Cemetery:	Fuller Road, Freeman, Bacon				
Epitaph or							Context:	Isolated				
SCRIPT (CO							Plot Placement:	Random				
							Grade Slope:	None				
							Exposure:	Encroaching Vegetation				
							Plot Accessories:	-				
							General Comments:	-				
Military M	ARKE	R _										
Marker Plot	Type:	Sin	gle									
Marker Desc	riptio	n Hea	adstone	2								
Family Plot l	ID:	-										
Family Plot 1	Name	:					Additional					
Associated Markers, IDs	s:	FU	FUL004		Information:							
(for this indi	vidua	l)										
Associated Individuals,	IDs:						References:					
(other individual)	duals))										

Marker ID:	FUL003	(Page 2 of 2)
------------	--------	---------------

Noah

PUBLIC WORKS
ENVIRONMENTAL DIVISION
FORT DRUM, NEW YORK







(Page 1 of 2)


屋公文	FORT DRUM, NEV							
FIRST NAME:				t ber				
MIDDLE NAME:								
LAST NAME:	North							
Maiden Name:								
BIRTH DA	TE: DEATH	DATE:						
DAY:	DAY:		5. P.					
MONTH:	MONTH:							
YEAR:	YEAR:							
	AGE:							
YEARS:	MONTHS:	DAYS:						
GENDER:								
EPITAPH OR SCRIPT:	N. N.							
			Map / Marker ID:	FUL004				
			Individual Plot ID:	FUL004				
			GPS (wgs84-18N)	lat: N44° 12' 58.442 long: W75° 32' 38.786				
			Cemetery:	Fuller Road, Freeman, Bacon				
EPITAPH OR			Context:	Isolated				
SCRIPT (CONT):			Plot Placement:	Random				
			Grade Slope:	None				
			Exposure:	Encroaching Vegetation				
			Plot Accessories:	-				
			General Comments:	-				
Military Markei	₹ _							
Marker Plot Type:	Single							
Marker Description	Footstone							
Family Plot ID:	-							
Family Plot Name:			Additional Information:					
Associated Markers, IDs:	FUL003		information:					
for this individual)							
Associated (Individuals, IDs:			References:					
(other individuals)								

Marker ID: FUL004 (PAGE 2 OF 2)

PUBLIC WORKS
ENVIRONMENTAL DIVISION
FORT DRUM, NEW YORK



North





(Page 1 of 2)


PUBLIC WORKS, ENVIRONMENTAL DIVISION FORT DRUM, NEW YORK

巴里	1		1.01	KI DKOWI,	NEW TORK						
FIRST NAM	E:	Mary									
MIDDLE NA	AME:						THE THE PARTY OF T				
Last Name	Ξ:	Ful	ler								
Maiden Na	AME:							DAVID FULLER			
BIRT	TH DA	TE:		DE	ATH DATE:			DIED			
DAY:				DAY:	23			Tcb.23.1851.			
MONTH:				Month:	February			ALE AA YESSA Me			
YEAR:				YEAR:	1851			ate the death of the right of			
			AGE.					The state of the s			
YEARS:	44		Монтн	is: 1	Days:						
GENDER:		F									
EPITAPH OF SCRIPT:	R	/	DIED /	Feb. 23, 1	/ DAVID FU 851, / AE. 4	4 Y.rs &					
					the death of my last End		Map / Marker ID:	FUL005			
		hi			-		Individual Plot ID:	FUL005			
							GPS (wgs84-18N)	8N) lat: N44° 12' 58.657 long: W75° 32' 37.815			
							Cemetery:	Fuller Road, Freeman, Bacon			
EPITAPH OF	2						Context:	Context: Contiguous			
SCRIPT (CC							Plot Placement: In Rows				
							Grade Slope:	Positive			
							Exposure:	Open			
							Plot Accessories:	-			
							General Comments:	-			
Military M	ARKE	R -									
Marker Plot	Type	: Si	ngle								
Marker Desc	criptio	n H	eadstone	e							
Family Plot	ID:	-									
Family Plot	Name	: :					Additional				
Associated Markers, IDs	s:	FUL006		Information:							
for this indi	vidua	1)									
Associated Individuals,	IDs:						References:				
other indivi	duals))									

Marker ID:	FUL005			(PAGE 2	2 of	2)

Mary	PUBLIC WORKS ENVIRONMENTAL DIVISION			
Fuller		FORT DRUM, NEW YORK		







(Page 1 of 2)

PUBLIC WORKS, ENVIRONMENTAL DIVISION

是一个		FORT D	RUM, N	EW YORK	31 (15101 (1000	See Cut
FIRST NAM	E:						
Middle Na	ME:						
Last Name	Ξ: F	uller					
Maiden Na	AME:						sed -
BIRT	TH DATE	Ξ.:	DEAT	TH DATE:			
Day:		D	AY:				
MONTH:		Mo	NTH:				
YEAR:		YE	AR:				
		AGE:					
YEARS:		MONTHS:		Days:		W. C	
GENDER:							
EPITAPH OR SCRIPT:	2	M. F.					
						Map / Marker ID:	FUL006
						Individual Plot ID:	FUL006
						GPS (wgs84-18N)	lat: N44° 12' 58.619 long: W75° 32' 37.747
						Cemetery:	Fuller Road, Freeman, Bacon
Epitaph or	2					Context:	Contiguous
SCRIPT (CO						Plot Placement:	In Rows
						Grade Slope:	Positive
						Exposure:	Open
						Plot Accessories:	-
						General Comments:	-
Military M.							
Marker Plot		Single					
Marker Desc	cription	Footstone					
Family Plot	ID:	-					
Family Plot	Name:					Additional	
Associated Markers, IDs	s:	FUL005				Information:	
for this indi	vidual)						
Associated ndividuals, in other individuals.						References:	

Marker ID: FUL006

(Page 2 of 2)

	CULTURAL RESOURCES
PUBLIC WORKS ENVIRONMENTAL DIVISIO FORT DRUM, NEW YORK	100 (6) 1 - 1 - 1 - 1

Fuller	





(Page 1 of 2)

	量四次	H. H.	PUBLIC			ONMENTAL NEW YORK				24	
F	IRST NAM	E:	Hatti	e					April Control		
N	IIDDLE NA	ME:	A						HARLEY AND		
L	AST NAME	Ξ:	Fuller						Market hell were		
N	IAIDEN NA	ME:							PARA A Susan	100	
	BIRT	TH DA	TE:		DE	ATH DATE:				-	
	DAY:				Day:	17				1	
	MONTH:				Month:	March		1 TO 1			
	YEAR:				YEAR:	1862					
				AGE:	•						
	YEARS:	0	Mo	HTMC	s: 9	Days:	9				
3	ENDER:		F								
	PITAPH OR CRIPT:	!	/ FL	JLLER	R / DIED	t of / Smith / March 17				CL	
			AE.	9 mo.	9ds.			Map / Marker ID:	FUL007		
								Individual Plot ID:	FUL007		
								GPS (wgs84-18N)	lat: N44° 12' 58.626 long: W75° 32' 37.848		
								Cemetery:	Fuller Road, Freeman, Bacon		
Ξ	PITAPH OR	<u>.</u>						Context:	Contiguous		
	CRIPT (CO							Plot Placement:	In Rows		
								Grade Slope:	Positive		
								Exposure:	Open		
								Plot Accessories:	-		
								General Comments:	-		
V	ilitary M	ARKE	R -								
V.	larker Plot	Type:	: Sing	le							
V.	larker Desc	riptio	n Head	dstone	2						
7	amily Plot l	ID:	-								
7	amily Plot l	Name	:					Additional			
	ssociated FUL008 farkers, IDs:		Information:								
f	or this indi	vidua	1)								
	ssociated dividuals, l	IDs:						References:			
c	ther indivi	duals))								

Marker ID: FUL007

Hattie

(Page 2 of 2)

(Page)	2 of 2)	CULTURAL RESOURCES
A	PUBLIC WORKS ENVIRONMENTAL DIVISIO	SECTION
	FORT DRUM, NEW YORK	屋山山





(Page 1 of 2)


PUBLIC WORKS, ENVIRONMENTAL DIVISION FORT DRUM, NEW YORK

国	FOR	T DRUM, N	NEW YORK			经验
FIRST NAME:						
MIDDLE NAME:					1360	
LAST NAME:	Fuller					
Maiden Name:						
BIRTH DA	TE:	DEA	TH DATE:			
DAY:		DAY:			200	
MONTH:	N	MONTH:				
YEAR:		YEAR:			争不	
	AGE:					
YEARS:	Months	5.	Days:			
GENDER:						
EPITAPH OR SCRIPT:	H. A. F.				4/2	
					Map / Marker ID:	FUL008
					Individual Plot ID:	FUL008
					GPS (wgs84-18N)	lat: N44° 12' 58.583 long: W75° 32' 37.782
					Cemetery:	Fuller Road, Freeman, Bacon
Epitaph or					Context:	Contiguous
SCRIPT (CONT):					Plot Placement:	In Rows
					Grade Slope:	Positive
					Exposure:	Open
					Plot Accessories:	-
					General Comments:	-
MILITARY MARKE						
Marker Plot Type:						
Marker Descriptio	n Footstone					
Family Plot ID:	-					
Family Plot Name					Additional Information:	
Associated Markers, IDs:	FUL007					
for this individual						
Associated Individuals, IDs:					References:	
other individuals)						

Marker ID: FUL008 (Page 2 of 2)

PUBLIC WORKS







(Page 1 of 2)

PUBLIC WORKS, ENVIRONMENTAL DIVISION


国	FORT DRU	JM, NEW YORK		
FIRST NAME:	Olive			
MIDDLE NAME:	E			
LAST NAME:	Patten			
MAIDEN NAME:				100 PROPERTY TO THE PARTY TO T
BIRTH DA	TE:	DEATH DATE:		Buch de Billion
DAY:	Day	15		
MONTH:	Mont	TH: November	10 m	A CONTRACTOR OF THE PARTY OF TH
YEAR:	YEAF	R: 1846	YEAR OF THE PARTY	
	AGE:			
YEARS: 16	MONTHS:	Days:		W W 1
GENDER:	F			
EPITAPH OR SCRIPT:		ghter of / George W.	&z	
SCRIPT.		en / died / Nov. 15, year / of her age.		
			Map / Marker ID:	FUL009
			Individual Plot ID:	
			GPS (wgs84-18N)	lat: N44° 12' 58.550 long: W75° 32' 37.920
			Cemetery:	Fuller Road, Freeman, Bacon
EPITAPH OR			Context:	Isolated
SCRIPT (CONT):			Plot Placement:	In Rows
			Grade Slope:	Positive
			Exposure:	Open
			Plot Accessories:	-
AU ITA DV MA DICE			General Comments:	-
MILITARY MARKE				
Marker Plot Type:				
Marker Descriptio	n Headstone			
Family Plot ID:	-			
Family Plot Name			Additional Information:	
Associated Markers, IDs:	FUL010			
(for this individual	1)			
Associated	FUL011, FUL01	13	References:	
Individuals, IDs:				
(other individuals)				

Marker ID: FUL009

(Page 2 of 2)

Olive	E	PUBLIC WORKS ENVIRONMENTAL DIVISIO
D		
Patten		FORT DRUM, NEW YORK








(Page 1 of 2)

E TOTAL P			ONMENTAL DIVISION NEW YORK				
FIRST NAME:					A FEBRUARY		
MIDDLE NAME:							
LAST NAME:	Patten						
MAIDEN NAME:							
BIRTH DAT	TE:	DEA	ATH DATE:	等	OFF		
DAY:		Day:			1 - 1 - 1 - 1 - 1 - 1 - 1 - 1 - 1 - 1 -		
MONTH:		MONTH:					
YEAR:		YEAR:					
	AGE:						
YEARS:	Month	s:	DAYS:				
GENDER:							
EPITAPH OR SCRIPT:	OEP				文学、省本、发生		
				Map / Marker ID:	FUL010		
				Individual Plot ID:	FUL010		
				GPS (wgs84-18N)	lat: N44° 12' 58.511 long: W75° 32' 37.835		
				Cemetery:	Fuller Road, Freeman, Bacon		
Epitaph or				Context:	Isolated		
SCRIPT (CONT):				Plot Placement:	In Rows Positive		
				Grade Slope:			
				Exposure:	Open		
				Plot Accessories:	-		
				General Comments:	-		
MILITARY MARKER	-						
Marker Plot Type:	Single						
Marker Description	Footstone						
Family Plot ID:	-						
Family Plot Name:				Additional			
Associated Markers, IDs:	FUL009			Information:			
(for this individual))						
Associated Individuals, IDs:				References:			
(other individuals)							

	CLIVILILITI IIII LILLI I ORIV	1	屋の国
Marker ID: FUL010	(Page 2 of 2)		CULTURAL RESOURCES
		PUBLIC WORKS ENVIRONMENTAL DIVISIO	SECTION
Patten		FORT DRUM, NEW YORK	- C 1 - 1 - 1 - 1





(Page 1 of 2)

PUBLIC WORKS, ENVIRONMENTAL DIVISION FORT DRUM. NEW YORK

屋の屋	FORT DRUM	I, NEW YORK		
FIRST NAME:	George			TERCET PARTY AND
MIDDLE NAME:	W			
LAST NAME:	Patten			
MAIDEN NAME:				
BIRTH DA	TE: DE	EATH DATE:		Con The Land Contract of the
DAY:	DAY:	3		
MONTH:	Month	: November		
YEAR:	YEAR:	1846	2	
	AGE:			
YEARS: 47	MONTHS:	DAYS:		
GENDER:	M			
EPITAPH OR SCRIPT:	GEORGE W. PAT 1846, / in the 47 ye	TEN / died / Nov. 3, ear / (of?) his age.		
			Map / Marker ID:	FUL011
			Individual Plot ID:	FUL011
			GPS (wgs84-18N)	lat: N44° 12' 58.473 long: W75° 32' 37.984
			Cemetery:	Fuller Road, Freeman, Bacon
EPITAPH OR			Context:	Contiguous
SCRIPT (CONT):			Plot Placement:	In Rows
			Grade Slope:	None
			Exposure:	Open
			Plot Accessories:	-
			General Comments:	-
MILITARY MARKE				
Marker Plot Type:	-			
Marker Description	n Headstone			
Family Plot ID:	-			
Family Plot Name			Additional Information:	
Associated Markers, IDs:	FUL012		information.	
for this individua	1)			
Associated Individuals, IDs:	FUL009, FUL013		References:	
(other individuals)				

Marker ID: FUL011

George


W

(Page 2 of 2)

PUBLIC WORKS
ENVIRONMENTAL DIVISION
FORT DRIIM NEW YORK







CEMETERY INTEREST

国	FORT DRUM, NEW YORK		THE PARTY OF THE P
FIRST NAME:			为 为人的一个
MIDDLE NAME:			
LAST NAME: P	atten		
MAIDEN NAME:			
BIRTH DATE	E: DEATH DATE:		
DAY:	DAY:		
MONTH:	MONTH:		
YEAR:	YEAR:		
	AGE:		THE REAL PROPERTY.
YEARS:	MONTHS: DAYS:		
GENDER:			AN 45 - 26 - 17 / 16
EPITAPH OR SCRIPT:	G. W. P.		
		Map / Marker ID:	FUL012
		Individual Plot ID:	FUL012
		GPS (wgs84-18N)	lat: N44° 12' 58.433 long: W75° 32' 37.906
		Cemetery:	Fuller Road, Freeman, Bacon
EPITAPH OR		Context:	Contiguous
SCRIPT (CONT):		Plot Placement:	In Rows
		Grade Slope:	None
		Exposure:	Open
		Plot Accessories:	-
		General Comments:	-
MILITARY MARKER	-		
Marker Plot Type:	Single		
Marker Description	Footstone		
Family Plot ID:	-		
Family Plot Name:		Additional	
Associated Markers, IDs:	FUL011	Information:	
(for this individual)			
Associated Individuals, IDs:		References:	
(other individuals)			

CEMETERY INTEREST FORM Marker ID: FUL012 (Page 2 of 2) CULTURAL RESOURCES
SECTION PUBLIC WORKS ENVIRONMENTAL DIVISION FORT DRUM, NEW YORK Patten



(Page 1 of 2)

PUBLIC WORKS, ENVIRONMENTAL DIVISION

量量		FORT DRUM,	NEW YORK		为自己 。但是是一种的特别的
FIRST NAME:	Elizabe	eth		(h.	ELIZAR FUIL
MIDDLE NAME:					avite of
LAST NAME:	Patten				ROLL THE TRANSPORT OF THE
MAIDEN NAME:					
BIRTH DA	ATE:	DE	ATH DATE:		
DAY:		DAY:	2	N/A	
MONTH:		MONTH:	January		The Walder of the Control of the Control
YEAR:		YEAR:	1847		
	A	AGE:			
YEARS: 42	Mon	NTHS:	Days:		
GENDER:	F				
EPITAPH OR SCRIPT:	Patten	n / died / Jan.	of / George W. 2, 1847, / in the 42		
	year /	of her age		Map / Marker ID:	FUL013
				Individual Plot ID:	FUL013
				GPS (wgs84-18N)	lat: N44° 12' 58.445 long: W75° 32' 38.008
				Cemetery:	Fuller Road, Freeman, Bacon
Epitaph or				Context:	Contiguous
SCRIPT (CONT):				Plot Placement:	In Rows
				Grade Slope:	None
				Exposure:	Open
				Plot Accessories:	-
				General Comments:	-
Military Marke	:R _				
Marker Plot Type	: Single	2			
Marker Description	n Heads	stone			
Family Plot ID:	-				
Family Plot Name	e:			Additional	
Associated Markers, IDs:	FUL0	14		Information:	
(for this individua	ıl)				
Associated Individuals, IDs:	FUL0	09, FUL011		References:	
(other individuals)				

Marker ID: FUL013

Elizabeth

(PAGE 2 OF 2)

PUBLIC WORKS
ENVIRONMENTAL DIVISION
FORT DRUM, NEW YORK







(Page 1 of 2)

量公司	PU			NMENTAL DIVISIONEW YORK	ON STATE OF THE PROPERTY OF TH	
FIRST NAME	Ξ:					
MIDDLE NAM	ME:					
LAST NAME:	: P	atten				
MAIDEN NAM	ME:					
BIRTH	н Date	<u>:</u>	DEA	TH DATE:		
DAY:			DAY:			
MONTH:		N	MONTH:			
YEAR:			YEAR:			
		AGE:				
YEARS:		Months	5:	DAYS:	SAMPLE STATES	
GENDER:						
EPITAPH OR SCRIPT:		(E.?) P.				
					Map / Marker ID:	FUL014
					Individual Plot ID:	FUL014
					GPS (wgs84-18N)	lat: N44° 12' 58.404 long: W75° 32' 37.934
					Cemetery:	Fuller Road, Freeman, Bacon
Epitaph or					Context:	Contiguous
SCRIPT (CON	NT):				Plot Placement:	In Rows
					Grade Slope:	None
					Exposure:	Open
					Plot Accessories:	-
					General Comments:	-
Military Ma	ARKER	-				
Marker Plot T	Гуре:	Single				
Marker Descr	ription	Footstone				
Family Plot II	D:	-				
Family Plot N	Vame:				Additional	
Associated Markers, IDs:	:	FUL013			Information:	
(for this indiv	vidual)					
Associated Individuals, II	Ds:				References:	
(other individ	luals)					

Marker ID: FUL014 (PAGE 2 OF 2)

PUBLIC WORKS
ENVIRONMENTAL DIVISION
FORT DRUM, NEW YORK









(Page 1 of 2)

PUBLIC WORKS, ENVIRONMENTAL DIVISION FORT DRUM, NEW YORK


FIRST NAME:	: <i>A</i>	Anna						died
MIDDLE NAM	ΛΕ:]	L					a chiba 79	
LAST NAME:	NAME: Bush					Layrsonis & alls		
MAIDEN NAM	ИЕ:							
BIRTH	H DAT	E.		DE	ATH DATE	•		
DAY:				Day:	6			The state of the s
MONTH:				Month:	February			Charleng At de V
YEAR:				YEAR:	1879			
		,	AGE:					A.S. UELLEUSH, E.
YEARS: 5	5	MC	:HTM	s: 6	DAYS	5		
GENDER:		F						
EPITAPH OR SCRIPT:		yr's 6	m's &	& 5 d's. /	Feb. 6, 187 PEARL L,	/ died /		
			Jan. 17, 1880: / AE 1 y'r. 1m's & 12d's / children of / G.S. & F. L. BUSH.				Map / Marker ID:	FUL015
		Cinicited / G.J. & F. L. DUSII.					Individual Plot ID:	FUL015a
							GPS (wgs84-18N)	lat: N44° 12' 58.376 long: W75° 32' 38.122
							Cemetery:	Fuller Road, Freeman, Bacon
EPITAPH OR							Context:	Isolated
SCRIPT (CON	IT):						Plot Placement:	In Rows
							Grade Slope:	None
							Exposure:	Encroaching Vegetation
							Plot Accessories:	-
							General Comments:	-
Military Mai	RKER	-	_					
Marker Plot T	ype:	Doub	ole					
Marker Descri	iption	Head	lstone	2				
Family Plot ID) :	-						
Family Plot Na	ame:						Additional	
Associated Markers, IDs:		FUL016, FUL017		Information:				
for this indivi	idual))						
Associated Individuals, ID		FUL	015b				References:	
other individu	uals)							

Marker ID: FUL015

(Page 2 of 2)

Anna	\mathbf{L}	PUBLIC WORKS
		ENVIRONMENTAL DIVISION
Bush		FORT DRUM, NEW YORK







(Page 1 of 2)

PUBLIC WORKS, ENVIRONMENTAL DIVISION FORT DRUM, NEW YORK

	-					
FIRST NAME:	Pearl	'earl				died to the
MIDDLE NAME:	L	J.			7	Fig. 1. bil S 79.
LAST NAME:	Bush					Taylisoms and S
MAIDEN NAME:						
BIRTH DA	TE:	DE	ATH DATE:			
DAY:		DAY:	17			17/1550
MONTH:		MONTH:	January			Chirchno M24
YEAR:		YEAR:	1880			Children of the
	AG	E.				R.S. LEL. BUSH.
YEARS: 1	MONT	HS: 1	Days:	12		
GENDER:	F					
EPITAPH OR SCRIPT:	yr's 6m's	s & 5 d's. /	Feb. 6, 1879 PEARL L, /	died /		
			1 y'r. 1m's & z F. L. BUSH		Map / Marker ID:	FUL015
		,			Individual Plot ID:	FUL015b
					GPS (wgs84-18N)	lat: N44° 12' 58.376 long: W75° 32' 38.122
					Cemetery:	Fuller Road, Freeman, Bacon
EPITAPH OR					Context:	Isolated
SCRIPT (CONT):					Plot Placement:	In Rows
					Grade Slope:	None
					Exposure:	Encroaching Vegetation
					Plot Accessories:	-
					General Comments:	-
MILITARY MARKE	R _					
Marker Plot Type:	Double	Double				
Marker Description	n Headsto	ne				
Family Plot ID:	-					
Family Plot Name	:				Additional	
Associated Markers, IDs:	FUL016	, FUL017			Information:	
for this individua	1)					
Associated Individuals, IDs:	FUL015	a			References:	
(other individuals))					


Marker ID: FUL015

Pearl

(Page 2 of 2)

(I NOL 2		CULTURAL RESOU
L	PUBLIC WORKS	SECTION
	ENVIRONMENTAL DIVISIO	N Extra B
	FORT DRUM, NEW YORK	里 01 三







(Page 1 of 2)


PUBLIC WORKS, ENVIRONMENTAL DIVISION

	FORT DRUM, NEW YORK		
FIRST NAME:			
MIDDLE NAME:			
LAST NAME: Bu	ush		
MAIDEN NAME:			
BIRTH DATE	: DEATH DATE:	ad also	
Day:	Day:		A Supplied S
MONTH:	MONTH:		Con
YEAR:	YEAR:		
	AGE:		
YEARS:	MONTHS: DAYS:		
GENDER:			
EPITAPH OR SCRIPT:	P. L.		
John T.		Map / Marker ID:	FUL016
		Individual Plot ID:	
			lat: N44° 12' 58.345 long: W75° 32' 37.998
		, ,	Fuller Road, Freeman, Bacon
_		Context:	Isolated
EPITAPH OR SCRIPT (CONT):		Plot Placement:	In Rows
		Grade Slope:	None
		Exposure:	Encroaching Vegetation
		Plot Accessories:	-
		General Comments:	-
MILITARY MARKER	-		
Marker Plot Type:	Single		
Marker Description	Footstone		
Family Plot ID:	-		
Family Plot Name:		Additional	
Associated Markers, IDs:	FUL015	Information:	
(for this individual)			
Associated Individuals, IDs:		References:	
(other individuals)			

Marker ID: FUL016 (PAGE 2 OF 2)

PUBLIC WORKS
ENVIRONMENTAL DIVISION
FORT DRUM, NEW YORK








E P	UBLIC WORKS, I FORT I		NMENTAL I EW YORK	DIVISION		
FIRST NAME:					- * * * * * *	
MIDDLE NAME:						
LAST NAME:	Bush					
MAIDEN NAME:						A CONTRACTOR OF THE SECOND
BIRTH DAT	E.	DEAT	H DATE:		3 N - 8	
DAY:		AY:				49.4
MONTH:	Mc	NTH:			A 13	
YEAR:	YE	EAR:				
	AGE:				AINS OF	
YEARS:	Months:		Days:			
GENDER:					7000	
EPITAPH OR SCRIPT:	(A. ?) L.				W 2	
					Map / Marker ID:	FUL017
					Individual Plot ID:	FUL017
					GPS (wgs84-18N)	lat: N44° 12' 58.309 long: W75° 32' 38.031
					Cemetery:	Fuller Road, Freeman, Bacon
EPITAPH OR					Context:	Isolated
SCRIPT (CONT):					Plot Placement:	In Rows
					Grade Slope:	None
					Exposure:	Encroaching Vegetation
					Plot Accessories:	-
					General Comments:	-
Military Marker	-					
Marker Plot Type:	Single					
Marker Description	Footstone					
Family Plot ID:	-					
Family Plot Name:					Additional	
Associated Markers, IDs:	FUL015				Information:	
for this individual)						
Associated ndividuals, IDs:					References:	
other individuals)						

Marker ID: FUL017 (Page 2 of 2)

PUBLIC WORKS



ENVIRONMENTAL DIVISION FORT DRUM, NEW YORK





層之		PUBLIC WORKS, ENVIRONMENTAL DIVISION FORT DRUM, NEW YORK							
FIRST NAM	IE:	Phebe							
MIDDLE NA	AME:	Ann							Statement - * 1
Last Nami	E:	Fuller							A MAINTANA AND AND AND AND AND AND AND AND AND
Maiden Na	AME:								
BIRT	TH DA	TE:			DEA	ATH DATE:			
Day:				Day	Y:	17			通常是到11 00000000000000000000000000000000000
MONTH:				Mon	TH:	March			
YEAR:				YEA	R:	1862			
			AGE:						
YEARS:	57	Mo	HTNC	s: 8		Days:			
GENDER:		F							
EPITAPH OF SCRIPT:	?	FUL	LER /	DIEI		e of / LUT Mar. 17, 18			
		57 yı	57 yrs 8 m.				Map / Marker ID:	FUL018	
								Individual Plot ID:	FUL018
								GPS (wgs84-18N)	lat: N44° 12' 58.618 long: W75° 32' 37.390
								Cemetery:	Fuller Road, Freeman, Bacon
EPITAPH OF	?							Context:	Isolated
SCRIPT (CC								Plot Placement:	In Rows
								Grade Slope:	Cross Slope
								Exposure:	Tree Overhang
								Plot Accessories:	-
								General Comments:	-
Military M									
Marker Plot	Type:	Sing	le						
Marker Desc	criptio	n Head	dstone)					
Family Plot	ID:	_							
Family Plot	Name	:						Additional	
Associated Markers, ID	s:	-						Information:	
for this indi	vidual	1)							
Associated ndividuals,	IDs:							References:	
other indivi	duals)								

Marker ID: FUL018

Phebe	Ann	PUBLIC WORI ENVIRONMENTAL D
Fuller		FORT DRUM, NEW







(Page 1 of 2)

PUBLIC WORKS, ENVIRONMENTAL DIVISION


国	FORT DRUM	, NEW YORK	34.5	Date and the second second second
FIRST NAME:	ohn			
MIDDLE NAME:			W. Aust	FOR INTEREST
LAST NAME:	Fuller			
MAIDEN NAME:			74	died .
BIRTH DAT	TE: DE	ATH DATE:		Konstantin is to be
DAY:	DAY:	29	18.2	
MONTH:	Month:	May		
YEAR:	YEAR:	1852	5 元。	
	AGE:			
YEARS: 83	MONTHS: 6	DAYS:		
GENDER:	M			
EPITAPH OR SCRIPT:	JOHN FULLER / c / aged 83 y'rs 6mo	lied / MAY 29, 1852	NAME	
			Map / Marker ID:	FUL019
			Individual Plot ID:	FUL019
			GPS (wgs84-18N)	lat: N44° 12' 58.520 long: W75° 32' 37.459
			Cemetery:	Fuller Road, Freeman, Bacon
EPITAPH OR			Context:	Isolated
SCRIPT (CONT):			Plot Placement:	In Rows
			Grade Slope:	Positive
			Exposure:	Tree Overhang
			Plot Accessories:	-
			General Comments:	Possible Father of Lodema Fuller (FUL020), given the names, dates, material type, stylistic
Military Markef	-			trends, and location.
Marker Plot Type:	Single			
Marker Description	Headstone			
Family Plot ID:	-			
Family Plot Name:			Additional	
Associated Markers, IDs:	-		Information:	
(for this individual))			
Associated Individuals, IDs:	FUL020		References:	
(other individuals)				

Marker ID: FUL019

PUBLIC WORKS
ENVIRONMENTAL DIVISION
FORT DRUM, NEW YORK



Jonn	
Fuller	



CEMETERY INTEREST

	臣 日	H		FOR	T DRUM,	NEW YORK		
F	IRST NAM	E:]	Loden	na			a	
N	IDDLE NA	ME:						
L	ast Name	Ξ:]	Fuller	.			× ×	and the sum of the sum
N	Maiden Na	AME:					1	During to
	BIRT	гн Dat	TE:		DE	ATH DATE:		A STORE SAN
	Day:				Day:	26		
	MONTH:			ľ	MONTH:	February		
	YEAR:				YEAR:	1858		
				AGE:				
	YEARS:		Mo	ONTHS	5:	Days:		
3	ENDER:		F					
	PITAPH OR CRIPT:	2	FULI	LER /	DIED /	of / John & Electa / Feb 26. 1858 /		
			(illeg	gible /	buried)		Map / Marker ID:	FUL020
							Individual Plot ID:	FUL020
							GPS (wgs84-18N)	lat: N44° 12' 58.503 long: W75° 32' 37.232
							Cemetery:	Fuller Road, Freeman, Bacon
	PITAPH OR	2					Context:	Isolated
5	CRIPT (CO	NT):					Plot Placement:	In Rows
							Grade Slope:	Negative
							Exposure:	Tree Overhang and Encroaching Vegetation
							Plot Accessories:	_
							General Comments:	John Fuller (FUL019) may be the father listed, given the names, dates, material type, stylistic
	ilitary M.							trends, and location.
	larker Plot	• •						
	larker Desc		n Head	lstone				
	amily Plot		-					
	amily Plot	Name:					Additional Information:	
	ssociated arkers, IDs	s:	FUL	021			information.	
f	or this indi	vidual)					
	ssociated dividuals,	IDs:	FUL	019			References:	
C	ther indivi	duals)						

Marker ID: FUL020

PUBLIC WORKS
ENVIRONMENTAL DIVISION
FORT DRUM, NEW YORK











E PL	JBLIC WORKS, ENVIRO FORT DRUM, N			图 "有意识" 医一种
FIRST NAME:				
MIDDLE NAME:				
LAST NAME: F	uller			
MAIDEN NAME:				
BIRTH DATE	DEA	TH DATE:		
DAY:	DAY:			
MONTH:	MONTH:		A Section of the Sect	
YEAR:	YEAR:		1 3 %	
	AGE:		11 - 12	
YEARS:	MONTHS:	Days:		
GENDER:				
EPITAPH OR SCRIPT:	(none / illegible)			
			Map / Marker ID:	FUL021
			Individual Plot ID:	FUL021
			GPS (wgs84-18N)	lat: N44° 12' 58.471 long: W75° 32' 37.170
			Cemetery:	Fuller Road, Freeman, Bacon
EPITAPH OR			Context:	Isolated
SCRIPT (CONT):			Plot Placement:	In Rows
			Grade Slope:	Negative
			Exposure:	Tree Overhang and Encroaching Vegetation
			Plot Accessories:	-
			General Comments:	-
MILITARY MARKER	-			
Marker Plot Type:	Single			
Marker Description	Footstone			
Family Plot ID:	-			
Family Plot Name:			Additional	
Associated Markers, IDs:	FUL020		Information:	
for this individual)				
Associated ndividuals, IDs:			References:	
other individuals)				

Marker ID: FUL021 (Page 2 of 2)

PUBLIC WORKS








SECTION	PUBLIC WOR		OF 2) ONMENTAL DIVISION NEW YORK		
FIRST NAME:	Timothy				
MIDDLE NAME:				, in	为更加的一种证明。
LAST NAME:	Bacon				
MAIDEN NAME:					计划是在分类的
BIRTH DA	TE:	DE	ATH DATE:		
DAY:		DAY:	24		
MONTH:		MONTH:	August		
YEAR:		YEAR:	1859		
YEARS: 77	AGE MONTH		DAYS:		Comment of the second
GENDER:	M			4	
EPITAPH OR SCRIPT:	TIMOTH 1869 / AI		I / DIED / Aug. 24,	Map / Marker ID:	FUL022
				Individual Plot ID:	
				` & '	lat: N44° 12' 58.340 long: W75° 32' 37.439
				Cemetery:	Fuller Road, Freeman, Bacon
EPITAPH OR SCRIPT (CONT):	y.rs. 5mo.	•		Context:	Contiguous
SCRIPT (CONT).				Plot Placement:	In Rows
				Grade Slope:	Negative
				Exposure:	Tree Overhang and Encroaching vegetation
				Plot Accessories:	_
MILITARY MARKE	R			General Comments:	
Marker Plot Type:					
· -					
Marker Descriptio	neadston	<u> </u>			
Family Plot ID:				A 111 1	
Family Plot Name Associated Markers, IDs:	<u> </u>			Additional Information:	
(for this individual	1)				
Associated Individuals, IDs: (other individuals)	FUL023			References:	

	_	CEMETERY INTEREST FO
Marker ID:	FUL022	(Page 2 of 2)

Timothy	PUBLIC WORKS
,	ENVIRONMENTAL DIVISION
Racon	FORT DRUM, NEW YORK








量公司	PU			ONMENTAL : NEW YORK	DIVISION		
FIRST NAME:	Lı	ісу					
MIDDLE NAMI	E:						
LAST NAME:	Bá	acon					外 机压性(1) (1)
Maiden Nami	IE:						Water State of the
BIRTH .	DATE	:	DE	ATH DATE:			
DAY:			Day:	10		*	AMPHY SHOW
MONTH:			Month:	January			Sec. 10. 10. 10. 10. 10. 10. 10. 10. 10. 10
YEAR:			YEAR:	1870			
		AGE:					
YEARS: 83	3	MONTH:	S:	DAYS:			
GENDER:		F					A Prom
EPITAPH OR SCRIPT:		BACON /	DIED /]	/ TIMOTHY Jan. 10, 18(7)			
		AE. 83 y'rs.				Map / Marker ID:	FUL023
						Individual Plot ID:	FUL023
						GPS (wgs84-18N)	lat: N44° 12' 58.274 long: W75° 32' 37.497
						Cemetery:	Fuller Road, Freeman, Bacon
EPITAPH OR						Context:	Contiguous
SCRIPT (CONT	т):					Plot Placement:	In Rows
						Grade Slope:	Negative
						Exposure:	Tree Overhang and Encroaching vegetation
						Plot Accessories:	-
						General Comments:	-
Military Mar	RKER	-					
Marker Plot Ty	ype:	Single					
Marker Descrip	Marker Description Headst		eadstone				
Family Plot ID) :	-					
Family Plot Na	ame:					Additional	
Associated Markers, IDs:		_				Information:	
for this individ	dual)						
Associated Individuals, ID (other individuals	Os:	FUL022				References:	

Marker ID:	FUL023		(P	AGE 2 OF 2)

Lucy	PUBLIC WORKS
	ENVIRONMENTAL DIVISIO
Racon	FORT DRUM NEW YORK







(Page 1 of 2)

PUBLIC WORKS, ENVIRONMENTAL DIVISION

屋	FORT DRUM, NEW YORK					AND THE STATE OF T
FIRST NAME:	Phebe					
MIDDLE NAME:						OH-Disses The
LAST NAME:	Pomero	Pomero				25 (552
Maiden Name:						
BIRTH DA	TE:	DEA	ATH DATE:			
DAY:	Ι	Day:	25			
MONTH:	Mo	ONTH:	January			
YEAR:	Y	EAR:	1852		1	
	AGE:					
YEARS: 77	MONTHS:		Days:			100
GENDER:	F				***	
EPITAPH OR SCRIPT:			CALEB POMER 2 / AE. 77 Y.rs.	RO/	in the second	
					Map / Marker ID:	FUL024
					Individual Plot ID:	FUL024
					GPS (wgs84-18N)	lat: N44° 12' 57.882 long: W75° 32' 38.005
					Cemetery:	Fuller Road, Freeman, Bacon
EPITAPH OR					Context:	Isolated
SCRIPT (CONT):					Plot Placement:	Random
					Grade Slope:	None
					Exposure:	Encroaching vegetation
					Plot Accessories:	_
					General Comments:	-
MILITARY MARKE						
Marker Plot Type:						
Marker Descriptio	n Headstone					
Family Plot ID:	-					
Family Plot Name					Additional Information:	
Associated Markers, IDs:	-				anomadon.	
for this individua)					
Associated ndividuals, IDs:					References:	
other individuals)						

		OLIVIL I LIXI	1141 -1
Marker ID:	FUL024	(PA	GE 2 OF

Marker ID:	FUL024	(Page 2 of 2)	(Page 2 of 2)		
Dhaha					

PUBLIC WORKS ENVIRONMENTAL DIVISION FORT DRUM, NEW YORK Pomero







(PAGE 1 OF 2)

PUBLIC WORKS, ENVIRONMENTAL DIVISION FORT DRUM, NEW YORK

FIRST NAME:	(Unknow	vn)			
MIDDLE NAME:					
LAST NAME:	(Unknov	wn)			
MAIDEN NAME:					
BIRTH DA	ATE:	DEA	TH DATE:		
DAY:		Day:			
MONTH:		MONTH:			
YEAR:		YEAR:			
YEARS:	AG. Mont		Days:		
GENDER:				/ NOW	
EPITAPH OR SCRIPT:	(illegi	ible / none)			
				Map / Marker ID:	FUL025
				Individual Plot ID:	FUL025
				GPS (wgs84-18N)	lat: N44° 12' 58.173 long: W75° 32' 36.536
				Cemetery:	Fuller Road, Freeman, Bacon
EPITAPH OR				Context:	Isolated
SCRIPT (CONT):				Plot Placement:	Random
				Grade Slope:	None
				Exposure:	Open
				Plot Accessories:	_
Military Marke	ER -			General Comments:	Possible marker (worked marble, deteriorating in ground, impossible to expose). Located 1935cm (155degrees, mag SE) from FUL020 (S corner HS foundation). 5 meters SE from E corner of depression. 75cm SW of tree stump (remains) in path.
Marker Plot Type	: (Unknov	wn)			
Marker Description	on (Unknow	wn)			
Family Plot ID:	-	-			
Family Plot Name	e:			Additional	
Associated Markers, IDs:	-			Information:	
(for this individua	al)				
Associated Individuals, IDs:				References:	
(other individuals	s)				

Marker ID: FUL025 (PAGE 2 OF 2)

(Unknown)

PUBLIC WORKS
ENVIRONMENTAL DIVISION
FORT DRUM, NEW YORK



