

(PAGE 1 OF 2)

FIRST NAM	ΛE:	Matil	da				
MIDDLE NA	AME:						
LAST NAME: G		Gardı	Gardner				CA-SAV ALVIN
MAIDEN N.	AME:						
	TH DA	TE:	E: DEATH DATE:				多是是这个人的人,但是不是一个人的人的人的人的人的人的人的人的人的人的人的人的人的人的人的人的人的人的人的
Day:			DAY:				
MONTH:			MONTH:			NO LIE WILL WAS	
YEAR:	1824		YE	AR:	1905		
			AGE:				24 - 1905 X
YEARS:	81		ONTHS:		Days:		
GENDER:		F					A Complete State of the state o
EPITAPH OF SCRIPT:	₹	MA	MATILDA HIS WIFE / 1824 - 1905				
						Map / Marker ID:	QUA001
						Individual Plot ID:	QUA001
						GPS (wgs84-18N)	lat: N44° 2' 59.319" long: W75° 46' 25.618
						Cemetery:	Quaker, Slocum - Child, Rappell
ЕРІТАРН ОГ	₹					Context:	Contiguous
SCRIPT (CO						Plot Placement:	In Rows
						Grade Slope:	None
						Exposure:	Tree Overhang
						Plot Accessories:	_
						General Comments:	-
MILITARY M							
Marker Plot			Single				
		n Hea	Headstone				
Family Plot		-	-				
Family Plot	Name	:				Additional Information:	
Associated Markers, IDs:		-	-			information.	
(for this ind	ividua	1)					
Associated Individuals,	IDs:	QUA	A002			References:	
(other indiv	iduals))					

Marker ID: QUA001	CEMETERY INTEREST FOR	RM CULTURAL RESOURCES
Matilda		PUBLIC WORKS ENVIRONMENTAL DIVISION
Gardner		FORT DRUM, NEW YORK



(PAGE 1 OF 2)

FIRST NAM	ΛΕ:	Edwi	n					
MIDDLE NA	AME:						以一类种	LANGE FOR MALE
LAST NAME: G		Gardı	Gardner					
MAIDEN N	AME:							A TOTAL A
BIR	TH DA	TE:		DEA	ATH DATE:	7		
DAY:			DAY:			· · · · · · · · · · · · · · · · · · ·		
MONTH:			MONTH:				WAY DESTONE FOR	
YEAR:	1826		Y	EAR:	1919			0 5 2 1 5 1 0 1 0 2 5 A
			AGE:				WE	
YEARS:	93	Mo	ONTHS:		DAYS:		NEW YEAR	
GENDER:		M					****	
EPITAPH OF SCRIPT:	₹	EDV	VIN GAI	RNDEF	R / 1826 - 1919			
							Map / Marker ID:	QUA002
							Individual Plot ID:	QUA002
							GPS (wgs84-18N)	lat: N44° 2' 59.342" long: W75° 46' 25.600
							Cemetery:	Quaker, Slocum - Child, Rappell
ЕРІТАРН ОГ	₹						Context:	Contiguous
SCRIPT (CO							Plot Placement:	In Rows
							Grade Slope:	None
							Exposure:	Tree Overhang
							Plot Accessories:	-
							General Comments:	-
MILITARY M	ÍARKE	R _	-					
Marker Plot	Type:	Sing	Single					
Marker Des	criptio	n Head	Headstone					
Family Plot	ID:	-	-					
Family Plot	Name	:					Additional	
Associated Markers, IDs:		-	-				Information:	
(for this ind	ividua	1)						
Associated Individuals,			A001				References:	
(other indiv	iduals))						

Marker ID: QUA002	CEMETERY INTEREST FORM (PAGE 2 OF 2)		CULTURAL RESOURCES
Edwin		PUBLIC WORKS ENVIRONMENTAL DIVISION	SECTION
Gardner		FORT DRUM, NEW YORK	



(PAGE 1 OF 2)

	PUBLIC WORKS		OF 2) ONMENTAL DIVISIONEW YORK	ON	
FIRST NAME:	Mary				
MIDDLE NAME:	E				Wal-
LAST NAME:	Genter			有大型	
MAIDEN NAME:					
BIRTH DA	TE:	DEA	TH DATE:		
Day:		DAY:			
MONTH:	N	IONTH:			
YEAR:	,	YEAR:		a Salar	
	AGE:				
YEARS:	Months	•	DAYS:		
GENDER:	F				7 10 10 10 10 10 10 10 10 10 10 10 10 10
EPITAPH OR SCRIPT:	Mary E. / C	Genter			
				Map / Marker ID:	QUA003
				Individual Plot ID:	QUA003
				GPS (wgs84-18N)	lat: N44° 2' 59.452" long: W75° 46' 25.890
				Cemetery:	Quaker, Slocum - Child, Rappell
EPITAPH OR				Context:	Isolated
SCRIPT (CONT):				Plot Placement:	In Rows
				Grade Slope:	None
				Exposure:	Tree Overhang
				Plot Accessories:	-
				General Comments:	-
Military Marke	R -				
Marker Plot Type:	Single				
Marker Descriptio	n (Unknown)				
Family Plot ID:	-				
Family Plot Name	:			Additional	
Associated Markers, IDs:	-			Information:	
(for this individua	1)				
Associated Individuals, IDs:				References:	
(other individuals)					

Marker ID: QUA003

(PAGE 2 OF 2)

Marker ID: QUA003	(Page 2	2 of 2)	CU	LTURAL RESOURCES
Mary	E		PUBLIC WORKS	LTURAL RESOURCES SECTION
Genter			ENVIRONMENTAL DIVISION FORT DRUM, NEW YORK	層可見
* CANADA				
	THE WAR WAY			



(Page 1 of 2)

E P	PUBLIC WORKS, ENVIRONMENTAL DIVISIO FORT DRUM, NEW YORK	N			
FIRST NAME:	Delbert		TO ELECTION OF THE PARTY OF THE		
MIDDLE NAME:]	I		SAMOR SAMOR		
LAST NAME:	Gardner		RITEEG GARDNER A		
MAIDEN NAME:					
BIRTH DAT	TE: DEATH DATE:				
DAY:	DAY: 11		programme to see		
MONTH:	MONTH: April		Æ 3 yrs 9 mos 213		
YEAR:	YEAR: 1887				
YEARS: 3	AGE: MONTHS: 9 DAYS: 2				
GENDER:	M				
EPITAPH OR SCRIPT:	DELBERT I. / SON OF / R.J. & E.G. GARDNER / DIED / April 11, 1887 /				
	AE. 3 yrs. 9mos. 2ds.	Map / Marker ID:	QUA004		
		Individual Plot ID:	QUA004		
		GPS (wgs84-18N)	lat: N44° 2' 59.576" long: W75° 46' 26.099		
		Cemetery:	Quaker, Slocum - Child, Rappell		
EPITAPH OR		Context:	Isolated		
SCRIPT (CONT):		Plot Placement:	In Rows		
		Grade Slope:	None		
		Exposure:	Tree Overhang and Encroaching Vegetation		
		Plot Accessories:	-		
		General Comments:	-		
MILITARY MARKER					
Marker Plot Type:	Single				
Marker Description	1 Headstone				
Family Plot ID:	-				
Family Plot Name:		Additional Information:			
Associated Markers, IDs:	QUA005	momation.			
for this individual)				
Associated Individuals, IDs:		References:			
(other individuals)					

Marker ID: QUA004

Delbert

(Page 2 of 2)

PUBLIC WORKS
ENVIRONMENTAL DIVISION
FORT DRIIM NEW YORK





I

Gardner	FORT DRUM, NEW YORK



(Page 1 of 2)

PUBLIC WORKS, ENVIRONMENTAL DIVISION

星	FORT DRU	JM, NEW YORK	TVISTOTV	
FIRST NAME:				
MIDDLE NAME:				
LAST NAME: Gardner				
MAIDEN NAME:				
BIRTH DA	TE:	DEATH DATE:	To the state of th	
DAY:	DAY			
MONTH:	Mon	тн:	W SOL	
YEAR:	YEA	R:		
	AGE:			
YEARS:	Months:	DAYS:		经产业区域的
GENDER:				化学
EPITAPH OR SCRIPT:	D. G.			
			Map / Marker ID:	QUA005
			Individual Plot ID:	QUA005
			GPS (wgs84-18N)	lat: N44° 2' 59.551" long: W75° 46' 26.045
			Cemetery:	Quaker, Slocum - Child, Rappell
EPITAPH OR			Context:	Isolated
SCRIPT (CONT):			Plot Placement:	In Rows
			Grade Slope:	None
			Exposure:	Tree Overhang and Encroaching Vegetation
			Plot Accessories:	-
			General Comments:	-
Military Marke	R _			
Marker Plot Type:	Single			
Marker Descriptio	n Footstone			
Family Plot ID:	-			
Family Plot Name	:		Additional	
Associated Markers, IDs:	QUA004		Information:	
for this individua	1)			
Associated Individuals, IDs:			References:	
(other individuals)				

Marker ID: QUA005

(PAGE 2 OF 2)

Marker ID: QUA005	(Page 2	2 of 2)	CU	LTURAL RESOURCES
			PUBLIC WORKS	SECTION
Gardner			ENVIRONMENTAL DIVISION FORT DRUM, NEW YORK	屋山屋
	是在不用景观			
	色层的处理多数			
以外,如果 以外认				
	L We -			

CULTURAL RESOURCES SECTION

CEMETERY INTEREST FORM

SECTION E	(PAGE 1 OF 2) PUBLIC WORKS, ENVIRONMENTAL DIVISION FORT DRUM, NEW YORK			N	
FIRST NAME:					
MIDDLE NAME:	L				
_AST NAME: Delancey				2 8	
MAIDEN NAME:					
BIRTH DA	TE:	DEA	ATH DATE:		The state of the s
DAY:		DAY:			
MONTH:		MONTH:			A CONTRACT OF THE PARTY OF THE
YEAR:		YEAR:			
	AGE				是据是印度的
YEARS:	MONTH	HS:	DAYS:		大学演员是4人。1994
GENDER:					
EPITAPH OR SCRIPT:	(illegible)	L. Delanc	ey / (illegible)		五十世,不理论。当
				Map / Marker ID:	QUA006
				Individual Plot ID:	QUA006
				GPS (wgs84-18N)	lat: N44° 2' 59.606" long: W75° 46' 26.225
				Cemetery:	Quaker, Slocum - Child, Rappell
EPITAPH OR				Context:	Contiguous
SCRIPT (CONT):				Plot Placement:	In Rows
				Grade Slope:	None
				Exposure:	Encroaching Vegetation
				Plot Accessories:	-
				General Comments:	-
MILITARY MARKE					
Marker Plot Type:					
Marker Descriptio	n Headston	e			
Family Plot ID:	-				
Family Plot Name	:			Additional Information:	
Associated Markers, IDs:	-			mormation.	
for this individua	1)				
Associated ndividuals, IDs:				References:	
other individuals))				

	i
Marker ID:	QUA006

(Page 2 of 2)

Marker ID:	QUA006	(Page 2	2 of 2)	CULTURAL RESOURCES		
		L		PUBLIC WORKS	SECTION	
Delancey				ENVIRONMENTAL DIVISION FORT DRUM, NEW YORK	屋 2015	
-						



(Page 1 of 2)

量公司	HHH	PUBLIC WORKS, ENVIRONMENTAL DIVISION FORT DRUM, NEW YORK				ION	* 20 Marie 1			and the	-year	Tale and the	
FIRST NAM	1E:	Lydia	<u> </u>						Service Service		Charles .		THE PARTY
MIDDLE NA	AME:	M							AT RES				
Last Nami	E:	Gardı	ner							. 0			
MAIDEN NA	AME:							7/6					
BIR	TH DA	TE:		DE	ath Da	TE:		W.					
DAY:			1	DAY:					2				
MONTH:			Mo	ONTH:					V .		"你多		
YEAR:	1840		Y	EAR:	1898				A LYBIA	M.CAR	ID VER	反於	
			AGE:							-			
YEARS:	58	Mo	ONTHS:		DAY	rs:						40	
GENDER:		F						F 1			/ · /	Z	
EPITAPH OF SCRIPT:	?		REST (in RDNER ,			IA M.			To Park	人类			
							Map / I	Marker ID:	QUA007				
							Individ	lual Plot ID:	QUA007				
							GPS (v	wgs84-18N)	lat: N44° 2	2' 59.646"	long: W	75° 46'	26.178
							Cemete	ery:	Quaker, Sl	ocum - C	hild, Rap	pell	
Epitaph of	₹						Contex	t:	Contiguou	S			
SCRIPT (CC							Plot Pla	acement:	In Rows				
							Grade S	Slope:	None				
							Exposu	re:	Open				
							Plot Ac	cessories:	-				
							Genera	l Comments:	-				
Military M	IARKEI	R -											
Marker Plot	Type:	Sing	gle										
Marker Des	criptio	n Hea	dstone										
Family Plot	ID:	-											
Family Plot	Name	:					Additio						
Associated Markers, ID	s:	-					Informa	ation:					
for this indi	ividual	1)											
Associated Individuals,							Referen	nces:					
other indivi	iduals)												

Marker ID: QUA007

(Page 2 of 2)

Warker ID.	(FAGE	2 OF 2)	CULTURAL RESOURCE
Lydia	M	PUBLIC WORKS ENVIRONMENTAL DIVISIO	SECTION
Gardner		FORT DRUM, NEW YOR	m 6 . 1 - 1 -





(PAGE 1 OF 2)

FIRST NAME:	Ebenezer			
MIDDLE NAME:			a wall find	
LAST NAME:	AST NAME: Schofield / Scofield			
MAIDEN NAME:			TO CONTRACT	EBENE/ASING / Co.
BIRTH DA		ATH DATE:		
DAY:		24	A KARA	多四角世口。
MONTH:	Month:	August	NO YOU	
YEAR:	YEAR:	1894		
	AGE:			
YEARS: 64	MONTHS:	Days:		
GENDER:	M		表合分(
EPITAPH OR SCRIPT:	EBENEZER / SCHO AUG. 24, 1894 / AE		是有关。 _的	
			Map / Marker ID:	QUA008
			Individual Plot ID:	QUA008
			GPS (wgs84-18N)	lat: N44° 2' 59.683" long: W75° 46' 26.143
			Cemetery:	Quaker, Slocum - Child, Rappell
Epitaph or			Context:	Contiguous
SCRIPT (CONT):			Plot Placement:	In Rows
			Grade Slope:	None
			Exposure:	Open
			Plot Accessories:	_
			General Comments:	-
MILITARY MARKE				
Marker Plot Type:				
Marker Descriptio	n Headstone			
Family Plot ID:	-			
Family Plot Name	:		Additional Information:	
Associated Markers, IDs:	-		information:	
(for this individual				
Associated Individuals, IDs:	QUA009		References:	
(other individuals)				

Marker ID: QUA008

(PAGE 2 OF 2)

Q011000	(I AGE 2	2012)	CU	LTURAL RESOURCES
Ebenezer			PUBLIC WORKS	SECTION
Schofield / Scofield			ENVIRONMENTAL DIVISION FORT DRUM, NEW YORK	賣不到



(PAGE 1 OF 2)

FIRST NAME:	Lois							
MIDDLE NAME:					为一种基础的			
LAST NAME:	Scofie	eld / So	chofie	ld				
MAIDEN NAME:					是"发"的"从"。	7-41-11188. T. MAGAS		
BIRTH DA	TE:		DE	ATH DATE:		WLUIS WI		
DAY:			Day:	23		Kwr X4		
MONTH:		M	IONTH:	August	and to keep the			
YEAR:		Y	YEAR:	1895	一大人尤			
YEARS: 71	Mo	<i>AGE:</i> ONTHS:		Days:				
GENDER:	M							
EPITAPH OR SCRIPT:	SCC	FIELD ,		EBENEZER AUG. 23, 1895 /	全省	美大了		
	AE.	71 YRS			Map / Marker ID:	QUA009		
					Individual Plot ID:	QUA009		
					GPS (wgs84-18N)	lat: N44° 2' 59.719" long: W75° 46' 26.105		
					Cemetery:	Quaker, Slocum - Child, Rappell		
EPITAPH OR					Context:	Contiguous		
SCRIPT (CONT):					Plot Placement:	In Rows		
					Grade Slope:	None		
					Exposure:	Open		
					Plot Accessories:	-		
					General Comments:	-		
MILITARY MARKE								
Marker Plot Type	: Sing	gle						
Marker Description	n Hea	dstone						
Family Plot ID:	-							
Family Plot Name	e:				Additional Information:			
Associated Markers, IDs:	-	-			information:			
(for this individua	1)							
Associated Individuals, IDs:		A008			References:			

CEMETERY INTEREST FORM

Marker ID: QUA009 (PAGE 2 OF 2)

Lois

PUBLIC WORKS
ENVIRONMENTAL DIVISION
FORT DRUM, NEW YORK





(PAGE 1 OF 2)

FIRST NAME:	Joel					
MIDDLE NAME:			於其一時	The second second		
LAST NAME:	Gardner		Carrier Service			
MAIDEN NAME:						
BIRTH DA	TE: DE	ATH DATE:		V & Sec		
DAY:	Day:		三海 角	THE RESIDENCE OF THE PARTY OF T		
MONTH:	Month:					
YEAR:	YEAR:	1880				
	AGE:		No.			
YEARS:	MONTHS:	Days:				
GENDER:	M		不是得看			
EPITAPH OR SCRIPT:	JOEL GARDNER / 1880 / (illegik					
		gible) 1878 / AE	Map / Marker ID:	QUA010		
	71 yrs (megrore)		Individual Plot ID:			
			GPS (wgs84-18N)	lat: N44° 2' 59.765" long: W75° 46' 26.060		
			Cemetery:	Quaker, Slocum - Child, Rappell		
EPITAPH OR			Context:	Contiguous		
SCRIPT (CONT):			Plot Placement:	In Rows		
			Grade Slope:	None		
			Exposure:	Open		
			Plot Accessories:	-		
			General Comments:	-		
MILITARY MARKE	R					
Marker Plot Type:	Double					
Marker Descriptio	n Headstone					
Family Plot ID:	-					
Family Plot Name	:		Additional			
Associated Markers, IDs:	-		Information:			
(for this individual						
Associated Individuals, IDs: (other individuals)	QUA010b		References:			
(carer mar raddis)						

Marker ID: QUA010

(Page 2 of 2)

	CULTURAL RESOURCE
PUBLIC WORKS ENVIRONMENTAL DIVISION FORT DRUM, NEW YORK	G . V . V

((I AOL Z OI Z)	C	ULTURAL RESOURCE
Joel		JBLIC WORKS NMENTAL DIVISION	SECTION
Gardner		DRUM, NEW YORK	量





(PAGE 1 OF 2)

FIRST NAM	E:	(Unk	nowi	n)					
MIDDLE NA	ME:					的是一种			
LAST NAME	Ξ:	Gardı	ner			Calmar 35			
MAIDEN NA	ME:								
BIRT	TH DA	TE:		DE	ATH DATE:		V 25.94		
Day:				Day:					
MONTH:				MONTH:					
YEAR:				YEAR:	1879				
			AGE.						
YEARS:	71	Mo	ONTH	S:	Days:				
GENDER:						发展是从 外	TORREST LIVE AND A STATE OF THE		
EPITAPH OR SCRIPT:	1	18	880 /	(illegib	DIED / (illegible) ble) /				
				/ (illeg (illegible)	gible) 1878 / AE	Map / Marker ID:	QUA010		
		71 9	10 ((inegrate)		Individual Plot ID:	QUA010b		
						GPS (wgs84-18N)	lat: N44° 2' 59.765" long: W75° 46' 26.060		
						Cemetery:	Quaker, Slocum - Child, Rappell		
EPITAPH OR	,					Context:	Contiguous		
SCRIPT (CO						Plot Placement:	In Rows None		
						Grade Slope:			
						Exposure:	Open		
						Plot Accessories:	-		
						General Comments:	-		
MILITARY M.	ARKE	R -							
Marker Plot	Type:	Dou	ble						
Marker Desc	riptio	n Hea	dstone	e					
Family Plot	ID:	-							
Family Plot 1	Name	:				Additional			
Associated Markers, IDs:		-				Information:			
(for this indi	vidua	1)							
Associated Individuals,	IDs:	QUA	A 010a	ì		References:			
(other individual)	duals))							

Marker ID: QUA010	(Page	2 of 2)	CU	ULTURAL RESOURCES
(Unknown)			PUBLIC WORKS ENVIRONMENTAL DIVISION	SECTION SECTION
Gardner			FORT DRUM, NEW YORK	星星
が出来する人	2000年1月1日			
		一个正义在xi		
		性分析	- () () () () () () () () () (
				Agram Agr
				企业
				N. Tr
		ALC: YE		一种工程
		(1) (1) (1) (1) (1) (1) (1) (1) (1) (1)	维在思想的意思。	



(PAGE 1 OF 2)

FIRST NAM	1E:	Eliza					
MIDDLE NA	AME:						
LAST NAME: Gardner							
MAIDEN NA	AME:					nave and Section 1	ELL ZAN
BIR	TH DA	TE:		DE.	ATH DATE:		
DAY:				Day:	25	3.64444	
MONTH:				Month:	October	ANALY E	
YEAR:				YEAR:	1894	的像水	
YEARS:	56	Mo	AGE: MONTHS: DAYS:				
GENDER:		F					
EPITAPH OF SCRIPT:	₹	ELIZ GAF		R / DIED	/ WARREN) / OCT. 25, 1894, /	New Year	
							QUA011
						Individual Plot ID:	QUA011
						GPS (wgs84-18N)	lat: N44° 2' 59.832" long: W75° 46' 25.998
						Cemetery:	Quaker, Slocum - Child, Rappell
ЕРІТАРН ОБ						Context:	Contiguous
SCRIPT (CC	ONT):					Plot Placement:	In Rows
						Grade Slope:	None
						Exposure:	Open
						Plot Accessories:	Flag
						General Comments:	-
MILITARY M		, ,	,			-	
Marker Plot							
Marker Des		n Head	dstone	e			
Family Plot		-					
Family Plot	Name	:				Additional Information:	
Associated Markers, IDs:		-	-			miormation:	
(for this indi	ividua	1)					
Associated Individuals,						References:	
(other individuals)							

Marker ID: QUA011

(Page 2 of 2)

Q 0.1011	(TAGE 2	2012)	CU	LTURAL RESOURCES
Eliza			PUBLIC WORKS	SECTION
Gardner			ENVIRONMENTAL DIVISION FORT DRUM, NEW YORK	
Gardner			TOKT DROM, NEW TOKK	



(Page 1 of 2)

	P	PUBLIC W	VORKS, ENVIR FORT DRUM,		DIVISION		
FIRST NAM	E:	Emma					
MIDDLE NA	ME:						
Last Name	AST NAME: Delancey						
Maiden Na	AME:						
BIRT	гн Dat	TE:	DE.	ATH DATE:			
DAY:			Day:	16			
MONTH:			MONTH:	July			
YEAR:			YEAR:	1878			
		1	AGE:				
YEARS:	20	Mor	NTHS: 2	Days:	6	**************************************	
GENDER:		F					
EPITAPH OR SCRIPT:	?	Died /	A / wife of / / July 16, 1878				
		mo. 6 / days				Map / Marker ID:	QUA012
						Individual Plot ID:	QUA012
						GPS (wgs84-18N)	lat: N44° 2' 59.719" long: W75° 46' 26.463
						Cemetery:	Quaker, Slocum - Child, Rappell
Epitaph of	?					Context:	Contiguous
SCRIPT (CC						Plot Placement:	In Rows
						Grade Slope:	None
						Exposure:	Tree Overhang and Encroaching Vegetation
						Plot Accessories:	-
						General Comments:	-
Military M	ARKEF	-					
Marker Plot	Type:	Single	2				
Marker Desc	cription	Heads	stone				
Family Plot	ID:	-					
Family Plot	Name:					Additional	
Associated Markers, IDs:		QUA	QUA013			Information:	
for this indi	vidual)					
Associated Individuals,		QUA(014			References:	
other indivi	duals)						

Marker ID:	QUA012

(Page 2 of 2)

	PUBLIC WORKS
E	ENVIRONMENTAL DIVISION



Emma





(Page 1 of 2)


E CONTRACTOR P		KS, ENVIRC RT DRUM, N	ONMENTAL DIVISION NEW YORK		
FIRST NAME:					
MIDDLE NAME:					
LAST NAME:	Delancey				
MAIDEN NAME:					A SHOW
BIRTH DAT	TE:	DEA	TH DATE:		
DAY:		DAY:			
MONTH:		Month:			
YEAR:		YEAR:			
	AGE:				**************************************
YEARS:	MONTH	s:	DAYS:	125	
GENDER:					
EPITAPH OR SCRIPT:	E. D.			N. A.	
				Map / Marker ID:	QUA013
				Individual Plot ID:	QUA013
				GPS (wgs84-18N)	lat: N44° 2' 59.676" long: W75° 46' 26.387
				Cemetery:	Quaker, Slocum - Child, Rappell
Epitaph or				Context:	Contiguous
SCRIPT (CONT):				Plot Placement:	In Rows
				Grade Slope:	None
				Exposure:	Tree Overhang and Encroaching Vegetation
				Plot Accessories:	-
				General Comments:	-
MILITARY MARKER	2 _				
Marker Plot Type:	Single				
Marker Description Footstone					
Family Plot ID:	-				
Family Plot Name:	mily Plot Name:				
Associated Markers, IDs:	QUA012			Information:	
(for this individual))				
Associated Individuals, IDs:				References:	
(other individuals)					

Marker ID: QUA013

(Page 2 of 2)

CU	LTURAL RESOURCES
	SECTION
ISION	量和外星
ORK	至 五

Delancey





(PAGE 1 OF 2)

FIRST INAM	ЛЕ:	Thomas					
MIDDLE NAME: Emmett						A STATE OF THE STA	
LAST NAME: Delancey							
MAIDEN N	AME:						一种
BIR	TH DA	TE:		DE.	ATH DATE:		
DAY:			DAY: 23		生为之一		
MONTH:				Month:	February	CANAL STREET	
YEAR:			YEAR: 1879		1777	第二次。	
			AGE.				
YEARS:	0	Mo	HTNC	1S: 7	Days: 8		
GENDER:		M					VELOCI SALVA
EPITAPH OF SCRIPT:	R	E. D	ELAN	NCEY / d	T / Son of / T.H. & ied Feb. 23, 1879, /		
			s 7 mo ed he:		. / Fond hopes lie	Map / Marker ID:	QUA014
						Individual Plot ID:	QUA014
						GPS (wgs84-18N)	lat: N44° 2' 59.780" long: W75° 46' 26.410
						Cemetery:	Quaker, Slocum - Child, Rappell
ЕРІТАРН ОІ	R					Context:	Contiguous
SCRIPT (CO	CTNC					Plot Placement:	In Rows
						Grade Slope:	None
						Exposure:	Open
						Plot Accessories:	Penny
						General Comments:	-
MILITARY M							
Marker Plot	• •						
Marker Des	•	n Head	dstone	e			
Family Plot		-					
Family Plot	Name	:				Additional	
Associated Markers, IDs:		QUA	QUA015			Information:	
(for this ind	ividua	1)					
Associated Individuals,	IDs:	QHA	A012			References:	
(other indiv	iduals))					

Marker ID: QUA014

(PAGE 2 OF 2)

Warker ID.	(TAGE Z	OF 2)	CULTURAL RESOURCES
Thomas	Emmett	PUBLIC WORKS ENVIRONMENTAL DIVISION	SECTION
Delancey		FORT DRUM, NEW YORK	屋 (1)





(Page 1 of 2)


量量	FORT DRU	JM, NEW YORK	The state of the s	
FIRST NAME:				
MIDDLE NAME:				
LAST NAME:	Delancey			
MAIDEN NAME:	-			
BIRTH DA	TE:	DEATH DATE:		
DAY:	Day	.		
MONTH:	MONT	TH:		
YEAR:	YEAF	₹:		
	AGE:			
YEARS:	MONTHS:	Days:		
GENDER:				
EPITAPH OR SCRIPT:	T. E. D.			
			Map / Marker ID:	QUA015
			Individual Plot ID:	QUA015
			GPS (wgs84-18N)	lat: N44° 2' 59.749" long: W75° 46' 26.335
			Cemetery:	Quaker, Slocum - Child, Rappell
EPITAPH OR			Context:	Contiguous
SCRIPT (CONT):			Plot Placement:	In Rows
			Grade Slope:	None
			Exposure:	Open
			Plot Accessories:	-
			General Comments:	-
MILITARY MARKE				
Marker Plot Type:				
Marker Descriptio	Footstone			
Family Plot ID:	-			
Family Plot Name			Additional Information:	
Associated Markers, IDs:	QUA014		mormation:	
for this individual)			
Associated Individuals, IDs:			References:	
(other individuals)				

Marker ID: QUA015 (PAGE 2 OF 2)

PUBLIC WORKS
ENVIRONMENTAL DIVISION
FORT DRUM, NEW YORK



Delancey





(Page 1 of 2)

量如初	וערשו	PUBLIC \		TRONMENTA M, NEW YOR			The same of the sa
FIRST NAMI	E:	Georg	e				
MIDDLE NA	ME:					S K K	Dispersion Committee of
LAST NAME	Ξ:	Cheev	er / Ghee	ver ?			
Maiden Na	ME:						H DIED WAY
BIRT	H DA	TE:	L	DEATH DATE	:	是被	No. 35. 15:11, W.
DAY:			DAY	8			
MONTH:			MONT	H:			
YEAR:			YEAR	: 1891			26ys. 3ms. 21ds. 16
		1	AGE:			- 1 4	
YEARS:	26	Мо	NTHS: 3	Days	21		
GENDER:		M					
EPITAPH OR SCRIPT:		(??)n.		HEEVER / 1 Aged / 26 ys.			
		ds.				Map / Marker ID:	QUA016
						Individual Plot ID:	QUA016
						GPS (wgs84-18N)	lat: N44° 3' 0.071" long: W75° 46' 26.032
						Cemetery:	Quaker, Slocum - Child, Rappell
Epitaph or						Context:	Isolated
SCRIPT (CO						Plot Placement:	In Rows
						Grade Slope:	None
						Exposure:	Tree Overhang
						Plot Accessories:	-
						General Comments:	-
Military Ma	ARKEF	٦ _					
Marker Plot	Type:	Single	e				
Marker Desc	riptio	n Heads	stone				
Family Plot I	D:	-					
Family Plot I	Name:					Additional	
Associated Markers, IDs:		QUA	017			Information:	
for this indiv	vidual)					
Associated Individuals, I	IDs:					References:	
other individ	duals)						

Marker ID: QUA016

(Page 2 of 2)

CULTURAL RESOURCES



(PAGE 1 OF 2)

FIRST NAME:							
MIDDLE NAME:				CANA K			
LAST NAME:	_AST NAME: Cheever / Gheever ?			A TOTAL			
MAIDEN NAME:				XIV VI			
BIRTH D	PATE:	Di	EATH DATE:				
DAY:		DAY:					
MONTH:		Month	:				
YEAR:		YEAR:					
YEARS:		AGE: ONTHS:	DAYS:				
GENDER:					TELL XIVE SER		
EPITAPH OR SCRIPT:	G						
				Map / Marker ID:	QUA017		
				Individual Plot ID:	QUA017		
				GPS (wgs84-18N)	lat: N44° 3' 0.052" long: W75° 46' 25.974		
				Cemetery:	Quaker, Slocum - Child, Rappell		
EPITAPH OR				Context:	Isolated		
SCRIPT (CONT)				Plot Placement:	In Rows		
				Grade Slope:	None Tree Overhang		
				Exposure:			
				Plot Accessories:	-		
				General Comments:	-		
MILITARY MARK							
Marker Plot Typ							
Marker Description Footstone							
Family Plot ID:	-	-					
Family Plot Nam				Additional Information:			
Associated Markers, IDs:	QUA	QUA016		information.			
(for this individu	ial)						
Associated Individuals, IDs:				References:			
(other individual	s)						

CUI	LTURAL RESOURCES
VISION ORK	SECTION

Marker ID: QUA017	(Page 2 of 2)		CULTURAL RESOURCES		
			PUBLIC WORKS	CULTURAL RESOURCES SECTION	
Cheever / Gheever ?			ENVIRONMENTAL DIVISION FORT DRUM, NEW YORK	量	
经产品的产业的 医克里克氏					
公院是我们们的对话。					
发生的发生在了是否 有关系	到沙里等特殊				
	"除"的"大"。 "然				
A MARKET	ASYMPTONIA				
	AND STATE OF THE S				
	THE PROPERTY OF THE PARTY OF TH				
	A TOTAL TOTAL				
	14121214				
	NALENA VANCON				
NOTE OF THE PARTY	Mary Mary				




PU				RONMENTAL , NEW YORK	DIVISION	*	
FIRST NAME: A		Abraham					•
MIDDLE NAME:							
LAST NAME: W		Wood					
Maiden Na	AME:					100	Abur Borako
BIRT	TH DAT	TE:	DE	ATH DATE:			Water Committee of the
Day:			Day:	5			
MONTH:			MONTH:	January			
YEAR:			YEAR:	1886			
		AGE					
YEARS:	84	MONTH	HS:	Days:			
GENDER:		M					
Epitaph or Script:	2		AM WOO! E. 84 YEA	D / Died / J RS	an. 5,		
						Map / Marker ID:	QUA018
						Individual Plot ID:	QUA018
						GPS (wgs84-18N)	lat: N44° 2' 59.782" long: W75° 46' 26.557
						Cemetery:	Quaker, Slocum - Child, Rappell
Epitaph or	2					Context:	Contiguous
SCRIPT (CO	NT):					Plot Placement:	In Rows
						Grade Slope:	None
						Exposure:	Tree Overhang and Encroaching Vegetation
						Plot Accessories:	-
						General Comments:	-
Military M	ARKEF	₹ _					
Marker Plot	Type:	Single					
Marker Desc	cription	n Headston	ie				
Family Plot	ID:	QUAFP0)1				
Family Plot	Name:	Gardner /	Wood /			Additional	
Associated Markers, IDs:		QUA019	, QUA024	1		Information:	
for this indi	vidual)					
Associated Individuals,	IDs:	QUA020				References:	
other indivi	duals)						

Marker ID: QUA018

PUBLIC WORKS
ENVIRONMENTAL DIVISION
FORT DRUM, NEW YORK



Abraham	1				
Wood					
	03	4	4	100	






(PAGE 1 OF 2)

FIRST NAME.									
MIDDLE NAME									
LAST NAME:	Woo	od					V. A.		
MAIDEN NAME	:						120		
BIRTH DATE: DEATH DATE:						46/31	A TAKE		
Day:			Day:						
MONTH:		Mon		MONTH:					
YEAR:			YEAR:			40000000000000000000000000000000000000			
		AGE:							
YEARS:	N	MONTHS:		DAYS:					
GENDER:									
EPITAPH OR SCRIPT:	A.	W.				文物			
						Map / Marker ID:	QUA019		
						Individual Plot ID:	QUA019		
						GPS (wgs84-18N)	lat: N44° 2' 59.733" long: W75° 46' 26.474		
						Cemetery:	Quaker, Slocum - Child, Rappell		
EPITAPH OR						Context:	Contiguous		
SCRIPT (CONT)	:					Plot Placement:	In Rows		
						Grade Slope:	None		
						Exposure:	Tree Overhang and Encroaching Vegetation		
						Plot Accessories:	_		
						General Comments:	-		
MILITARY MARK									
Marker Plot Typ		ngle							
Marker Descript	ion Fo	otstone							
Family Plot ID:		JAFP01							
Family Plot Nan	ne: Ga	Gardner / Wood				Additional			
Associated Markers, IDs:		J A 018,	QUA024			Information:			
(for this individu	ual)								
Associated Individuals, IDs	:					References:			
(other individua	ls)								

Marker ID: OUA019 (PAGE 2 OF 2)

PUBLIC WORKS VIRONMENTAL DIVISIO ORT DRUM, NEW YORK	- C

QONOT)	PUBLIC WORKS ENVIRONMENTAL DI	
Wood	FORT DRUM, NEW Y	60.7-20-



CULTURAL RESOURCES SECTION

CEMETERY INTEREST FORM


SECTION	PUBLIC WOR		OF 2) ONMENTAL DIVISION NEW YORK				
FIRST NAME:	Permillia	l					
MIDDLE NAME:							
LAST NAME:	Wood						
MAIDEN NAME:				1921			
BIRTH DA	TE:	DE.	ATH DATE:		and is is early the		
DAY:		Day:	16				
MONTH:		MONTH:	April				
YEAR:		YEAR:	1886				
YEARS: 82	AGE Month		Days:				
GENDER:	F						
EPITAPH OR SCRIPT:			of / ABRAHAM Apr. 16, 1886, / AE.				
	82 YEAR		11	Map / Marker ID:	QUA020		
				Individual Plot ID:			
					lat: N44° 2' 59.824" long: W75° 46' 26.516		
				Cemetery:	Quaker, Slocum - Child, Rappell		
_				Context:	Contiguous		
EPITAPH OR SCRIPT (CONT):				Plot Placement:	In Rows		
				Grade Slope:	None		
				Exposure:	Open		
				Plot Accessories:	Flag		
				General Comments:	-		
Military Marke	R (flag)						
Marker Plot Type:	Single						
Marker Description	n Headston	ne					
Family Plot ID:	QUAFP0)1					
Family Plot Name	: Gardner	/ Wood		Additional			
Associated Markers, IDs:	QUA021	, QUA024		Information:			
(for this individua	1)						
Associated Individuals, IDs:	QUA018			References:			

Marker ID: QUA020

PUBLIC WORKS	
ENVIRONMENTAL DIVISIO	N
FORT DRUM, NEW YORK	



Permillia	
Wood	





(PAGE 1 OF 2)

		5									
	IRST NAM	E:									
\	IIDDLE NA	ME:						A CONTRACT OF THE SECOND			
_AST NAME: W			Wood	l							
\	1aiden Na	ME:						XIII			
	BIRT	H DAT	TE:		DEA	ATH DATE:					
	DAY:				Day:						
	MONTH:			N	MONTH:						
	YEAR:				YEAR:				A ANN Y		
				AGE:							
	YEARS:		Mo	ONTHS	5.	DAYS:		TO A STATE OF			
j	ENDER:										
	PITAPH OR CRIPT:		P. W	7.					# 1/2		
								Map / Marker ID:	QUA021		
							Individual Plot ID:	QUA021			
							GPS (wgs84-18N)	lat: N44° 2' 59.771" long: W75° 46' 26.442			
								Cemetery:	Quaker, Slocum - Child, Rappell		
	PITAPH OR							Context:	Contiguous		
5	CRIPT (CO	NT):						Plot Placement:	In Rows		
								Grade Slope:	None		
								Exposure:	Open		
								Plot Accessories:	_		
								General Comments:	-		
	ilitary M										
	arker Plot		Sing								
	larker Desc	_									
	amily Plot l			AFP01							
amily Plot Name:		Gard	lner / V	Vood			Additional				
Associated Markers, IDs:		QUA	A020, (QUA024			Information:				
f	or this indi	vidual)								
	ssociated dividuals, l	IDs:						References:			
C	ther indivi	duals)									

Marker ID: QUA021 (PAGE 2 OF 2)

PUBLIC WORKS
ENVIRONMENTAL DIVISION
FORT DRUM, NEW YORK



Wood



(Page 1 of 2)


国国	FORT DRUM, NEW YORK			The state of the s				
FIRST NAME:	Chalkley				10/1/198			
MIDDLE NAME:								
LAST NAME:	Gardner					S Jones William		
MAIDEN NAME:					The second second			
BIRTH DA	TE:	DE	ATH DATE:			To July Filling		
DAY:		Day:	18					
MONTH:		MONTH:	July					
YEAR:		YEAR:	1875			WW WW		
	AGE							
YEARS: 44	MONTH	IS: 1	Days:	26		TO THE REAL PROPERTY.		
GENDER:	M							
EPITAPH OR SCRIPT:	16, 1875,	/ AE. 44 y	ONER / died rs. 1 mos &			传统的人的第三人称		
	days / Fa	ther (we?) miss thee.		Map / Marker ID:	QUA022		
					Individual Plot ID:	QUA022		
					GPS (wgs84-18N)	lat: N44° 2' 59.908" long: W75° 46' 26.589		
					Cemetery:	Quaker, Slocum - Child, Rappell		
EPITAPH OR					Context:	Contiguous		
SCRIPT (CONT):					Plot Placement:	In Rows		
					Grade Slope: None			
					Exposure: Open			
					Plot Accessories:	Flag		
					General Comments:	-		
Military Marke	, 0,							
Marker Plot Type:								
Marker Descriptio								
Family Plot ID:	amily Plot ID: QUAFP01							
Family Plot Name	: Gardner /	Wood			Additional			
Associated Markers, IDs:	QUA023,	, QUA024	ļ		Information:			
for this individua								
Associated Individuals, IDs: (other individuals)					References:			

Marker ID: QUA022

Chalkley

PUBLIC WORKS
ENVIRONMENTAL DIVISION
FORT DRIIM NEW YORK







(PAGE 1 OF 2)

FIRST NAM	E:					and the second					
Middle Na	ME:										
LAST NAME	<u> </u>	Gardner									
Maiden Name:						26 113	A CONTRACTOR OF THE PARTY OF TH				
BIRT	TH DAT	E:	DEA	TH DATE:							
DAY:		DAY:									
MONTH:		ľ	MONTH:								
YEAR:			YEAR:								
		AGE:		_							
YEARS:		MONTHS	5:	Days:							
GENDER:											
EPITAPH OR SCRIPT:		C. G.									
ocript:						Map / Marker ID:	QUA023				
						Individual Plot ID:					
						GPS (wgs84-18N)	lat: N44° 2' 59.858" long: W75° 46' 26.49				
						Cemetery:	Quaker, Slocum - Child, Rappell				
EPITAPH OR						Context:	Contiguous				
SCRIPT (CO	NT):					Plot Placement:	In Rows				
						Grade Slope:	None				
						Exposure:	Open				
						Plot Accessories: -					
						General Comments:	-				
AILITARY MA											
Marker Plot	Type:	Single									
Marker Desc	ription	Footstone									
Family Plot 1	ID:	QUAFP01									
Family Plot I	Name:	Gardner / V	Wood			Additional					
Associated QUA022, QUA024 Markers, IDs:			Information:								
for this indi	vidual)										
Associated ndividuals, I	IDs:					References:					
other indivi	duals)										

Marker ID: QUA023

	COLI
PUBLIC WORKS	
ENVIRONMENTAL DIVISION	N
FORT DRUM, NEW YORK	



Gardner	FORT DRUM, NEW YORK




(PAGE 1 OF 2)

FIRST NAME:										
MIDDLE NAME:										
LAST NAME:	Gardn	ner / Wood	l							
MAIDEN NAME:					数2000000000000000000000000000000000000					
BIRTH D	ATE:	L	PEATH DATE:							
DAY:		DAY:								
MONTH:		Month	1:	7						
YEAR:		YEAR		The same						
YEARS:		AGE: ONTHS:	DAYS:							
GENDER:										
EPITAPH OR SCRIPT:	G									
				Map / Marker ID:	QUA024					
				Individual Plot ID:	QUA024					
				GPS (wgs84-18N)	lat: N44° 2' 59.818" long: W75° 46' 26.54					
				Cemetery:	Quaker, Slocum - Child, Rappell					
EPITAPH OR				Context:	Contiguous					
SCRIPT (CONT):				Plot Placement:	In Rows					
				Grade Slope:	None					
				Exposure:						
				Plot Accessories:	_					
				General Comments:	-					
MILITARY MARK										
Marker Plot Type										
Marker Descripti										
Family Plot ID:		AFP01								
Family Plot Nam		lner / Wood		Additional Information:						
Associated Markers, IDs:		A018, QUA0 A021, QUA02	19, QUA020, 22, QUA023	mornation.						
(for this individu	al)									
Associated Individuals, IDs:				References:						
(other individual	s)									

Marker ID: QUA024

CU	LTURAL RESOURCES
	SECTION
ISION	屋200万433
ORK	E

	PUBLIC WORKS
	ENVIRONMENTAL DIVIS
Gardner / Wood	FORT DRUM, NEW YOR





	The late of the la	PUBLIC V	WORKS		OF Z) ONMENTAL NEW YORK	DIVISION								
FIRST NAME	E:	James												
MIDDLE NA	ME:	Н						JANIES IL						
LAST NAME	:	Palme	er					。所谓中A中X中X5月,并为						
MAIDEN NA	ME:							X 1 18:44 - 1907 TOX VY						
BIRT	H DA	TE:		DE.	ATH DATE:			有個所質的を入る						
DAY:				DAY:				So NV Cav.						
MONTH:			M	IONTH:				14 下海海						
YEAR:	1844		`	YEAR:	1907									
		,	AGE:											
YEARS:	73	Мо	NTHS:		Days:									
GENDER:		M												
EPITAPH OR					ER / 1844 -	1907 /								
SCRIPT:		Co. C	C. / 20 I	N.Y. Ca	V.		以源							
							Map / Marker ID:	QUA025						
							Individual Plot ID:	QUA025						
							GPS (wgs84-18N)	lat: N44° 3' 0.199" long: W75° 46' 26.451						
							Cemetery:	Quaker, Slocum - Child, Rappell						
EPITAPH OR							Context:	Contiguous						
SCRIPT (CO	NT):						Plot Placement:	In Rows						
							Grade Slope:	Negative						
							Exposure:	Open						
							Plot Accessories:	-						
							General Comments:	New Veteran Marker placed on 7 May 2012.						
MILITARY MA				v.										
Marker Plot														
Marker Descri	_	n Head	stone											
Family Plot I		-												
Family Plot N	Name):					Additional Information:	PALMER, JAMES H.—Age, 19 years. Enlisted, August 11,						
Associated Markers, IDs	, .	-					information.	1863, at Le Roy; mustered in as private, Co. C,						
								September 3, 1863, to serve three years; mustered out, June						
(for this indiv	vidua	1)						24, 1865, froih' - hospital. Albany. N. Y .						
Associated							References:	Military Roster (
Individuals, I	Ds:							http://dmna.ny.gov/historic/reghist/reghistindex.htm)						
(other individ	luale))						,						
(Julia marvio	auuis,	,												

Marker ID: QUA025

James	Н	PUBLIC WORKS
		ENVIRONMENTAL DIVISIO
Dalmor		FORT DRUM, NEW YORK







量公司	T T	PUBLIC V	WORKS, EN' FORT DRU			DIVISION							
FIRST NAM	IE:	Lorenz	ZO						144				
MIDDLE NAME:								La coll	202				
LAST NAME: Palmer							100	AL	新工工。 在五轮				
Maiden N	AME:												
BIR	TH DA	TE:	1	Death L	DATE:			1118-31	CAT COM				
DAY:			DAY	/ :									
MONTH:			Монт	гн:									
YEAR:	1816		YEAF	R: 1897	•			A	一个				
		P	AGE:					5 P - 1	17				
YEARS:	79	Мо	NTHS:		AYS:				TOTAL .				
GENDER:		M						And the state of t					
EPITAPH OF SCRIPT:	?	LORE	ENZO / PA	ALMER /	/ 1816 - 1	1897							
							Map / Marker ID:	QUA026					
							Individual Plot ID:	QUA026					
							GPS (wgs84-18N)	lat: N44° 3' 0.260"	long: W75° 46' 26.398				
							Cemetery:	Quaker, Slocum - Child, Rappell					
EPITAPH OF	₹						Context:	Contiguous					
SCRIPT (CC							Plot Placement:	In Rows					
							Grade Slope:	Negative Open					
							Exposure:						
							Plot Accessories: -						
							General Comments:	-					
Military M	IARKE	R _											
Marker Plot	Type:	Single	e										
Marker Des	criptio	n Heads	stone										
Family Plot	ID:	-											
Family Plot	Name	:					Additional						
Associated Markers, ID	s:	-				Information:							
for this indi	ividua	1)											
Associated ndividuals,	IDs:	QUA	027				References:						
other indivi	iduals))											

Marker ID: QUA026

(PAGE 2 OF 2)

PUBLIC WORKS
ENVIRONMENTAL DIVISION
FORT DRIM NEW YORK



Lorenzo	PUBLIC WORKS ENVIRONMENTAL DIVISION	ESECTION 1
Palmer	ENVIRONMENTAL DIVISION FORT DRUM, NEW YORK	屋鱼屋




量公	HH	PUBLIC WORKS, ENVIRONMENTAL DIVISION FORT DRUM, NEW YORK									Tax and tax an							-		
FIRST NAM	E:	Pamilia									A PARTY OF				All la			331	military.	-
MIDDLE NA	ME:	E: A											11.1							
Last Name	Ξ:	Palm	er									表演		15	r.	0/				
Maiden Na	AME:										200 A	W/S	108	ENZ	0 7	/\ti	JER			September 1
BIRT	гн Da	TE:		1	DEA	TH [DATE:							D	(c_{i})					
Day:				Day	' : :	17							and t	ily	17	189				
MONTH:				Монт	гн: ј	July								15.7		T^{3} .			1	
YEAR:				YEAF	₹:	1895								Q. V.		er k				à
			AGE:	•								2						1		
YEARS:	77	Mo	ONTH	s: 0			AYS:	15			CANADA MARIA				10		N			
GENDER:		F																		7
EPITAPH OR SCRIPT:	R	PAL	PAMELIA A. / Wife of / LORENZO PALMER / Died / July 17, 1895, / AE									1	130	36						200
		77 y	77 yrs & 15 Days							Map / Ma	p / Marker ID: QUA027									
											al Plot ID:	QUA027								
											s84-18N)	lat: N44° 3' 0.293" long: W75° 46' 26.363								
												Quaker, Slocum - Child, Rappell								
EPITAPH OR	?									Context:		Contiguous								
SCRIPT (CO										Plot Place	ment:	: In Rows								
										Grade Slo	pe:	Negative								
										Exposure:		Tree Overhang								
										Plot Acce	ssories:	-								
										General C	comments:	-								
MILITARY M	ARKE	R _																		
Marker Plot	Type:	Sing	gle																	
Marker Desc	criptio	n Hea	Headstone																	
Family Plot	ID:	-																		
Family Plot	Name	:								Additiona										
Associated Markers, IDs	s:	-								Information	on:									
for this indi	vidua	1)																		
Associated ndividuals,	IDs:	QUA	A 026							Reference	es:									
other indivi	duals))																		

Marker ID: QUA027

(PAGE 2 OF 2)

Pamilia	A
n 1	








(Page 1 of 2)

FORT DRUM, NEW YORK		Sept 14		100	Land St.						
F	IRST NAME: William				《						
N	IIDDLE N <i>a</i>	AME:	S						MILHIA		
L	AST NAMI	E:	Barbı	ur						- 412	14
N	MAIDEN NAME:						Solor	C.	14970		
	BIRT	TH DA	TE:		DE	ЕАТН ДАТЕ:			" Italia	Hin Si	力。企业
	Day:				Day:	24			BARBI	JR.	
	Month:				Month:	September		以 產業	al life		情也是
	YEAR:				YEAR:	1875			Sept.24.	1875.	
				AGE:	•				E.2 Lys. 11.	nis, 5ds.	
	YEARS:	24	Me	ONTH	s: 11	Days:	5	R	Gane bus nat fo	retten.	MAN TO SERVICE STATE OF THE SE
3	ENDER:		M								V 集大
	PITAPH OF CRIPT:	?				of / Selah V R, / Died /		Dit V		长数	
			1875	1875 / AF 24 we 11 me 5 de / Cono				Map / Marker ID:	QUA028	NO TO SELECT	
			but	1101 101	igotten			Individual Plot ID:			
								GPS (wgs84-18N)	lat: N44° 3' 0.147"	long: W75°	° 46' 26.667
								Cemetery:	Quaker, Slocum - C	Child, Rappe	11
<u>-</u> 1	PITAPH OF	>						Context:	Contiguous		
	CRIPT (CC							Plot Placement:	In Rows		
								Grade Slope:	Cross Slope		
								Exposure:	Open		
								Plot Accessories:	-		
								General Comments:	-		
ΛI	ilitary M	ARKE	R -								
V	arker Plot	Type	Sing	gle							
V	arker Desc	criptic	n Hea	dstone	2						
78	mily Plot	ID:	-								
7	mily Plot	Name	»:					Additional			
	ssociated arkers, ID	s:	-					Information:			
f	or this indi	vidua	1)								
n	ssociated dividuals, ther indivi			A029,	QUA03	1		References:			

Marker ID: QUA028

William	S	PUBLIC WORKS
		ENVIRONMENTAL DIV
Barbur		FORT DRUM, NEW Y








(PAGE 1 OF 2)

FIRST NAME: S		Selah						
MIDDLE NAME: W		TO STATE OF THE ST	All the second of the					
LAST NAME	E:	Barbı	ır					
MAIDEN NA	ME:							
BIRT	TH DAT	E:		DEA	ATH DATE:	库登除的	A LU TA	(1) (1) (1)
DAY:				DAY:	26	NA VIZE	TAIT WY	M. M.
MONTH:			Mo	ONTH:	April		BABB	ULIZINA
YEAR:			Y	EAR:	1900	是你你是	כן בל זל כל	
YEARS:	50		AGE: ONTHS:	8	Days:		pr. 26,190	pox (Tax)
GENDER:		M				TO KING THE PARTY OF THE PARTY	AVIS I	
EPITAPH OR SCRIPT:		26, 1		ged 50	UR / DIED / Apr. Yrs. 8 mos. /			
				,			QUA029	
						Individual Plot ID:		
						GPS (wgs84-18N)	lat: N44° 3' 0.207"	long: W75° 46′ 26.613
						Cemetery:	Quaker, Slocum - Child, Rappell	
Epitaph or						Context:	Contiguous	
SCRIPT (CO	NT):					Plot Placement:	In Rows	
						Grade Slope:	Cross Slope	
						Exposure:	Open	
						Plot Accessories:	-	
NA						General Comments:	-	
MILITARY M.								
Marker Plot		Sing						
Marker Desc	_	Head	dstone					
Family Plot		-						
Family Plot	Name:					Additional Information:		
Associated Markers, IDs:		QUA	QUA030			information.		
(for this indi	vidual))						
Associated Individuals,	IDs:	QUA	A028, QU	J A 031		References:		
(other indivi	duals)							

Marker ID: QUA029

Selah	W	PUBLIC WORKS
		ENVIRONMENTAL DIVISION
Barbur		FORT DRUM, NEW YORK







(PAGE 1 OF 2)

FIRST NAME:						
MIDDLE NAME:						
LAST NAME:	Barbı	ur				
MAIDEN NAME:						
BIRTH D.	ATE:	\mathcal{D}	PEATH DATE:			
DAY:		DAY:				
MONTH:		Month	1:			
YEAR:		YEAR:				
		AGE:				
YEARS:	Mo	ONTHS:	Days:			
GENDER:				工人的		
EPITAPH OR SCRIPT:	(non	ne)			复发和 。2008年	
				Map / Marker ID:	QUA030	
				Individual Plot ID:	QUA030	
				GPS (wgs84-18N)	lat: N44° 3' 0.168" long: W75° 46' 26.540	
				Cemetery:	Quaker, Slocum - Child, Rappell	
EPITAPH OR				Context:	Contiguous	
SCRIPT (CONT):				Plot Placement:	In Rows	
				Grade Slope:	Cross Slope	
				Exposure:	Open	
				Plot Accessories:	-	
				General Comments:	-	
MILITARY MARKI						
Marker Plot Type						
Marker Descripti	on Foot	tstone				
Family Plot ID:	-					
Family Plot Nam	e:			Additional Information:		
Associated Markers, IDs:	QUA	A029		information:		
(for this individu	al)					
Associated Individuals, IDs:				References:		
(other individuals	s)					

	_	CEMETERY INTEREST FORM
Marker ID:	QUA030	(PAGE 2 OF 2)

CU	LTURAL RESOURCES
	SECTION
ISION	屋2000公司
ORK	星

(TAGE ZOLZ)		Ct	LTURAL RESOURCE
Dl		PUBLIC WORKS ENVIRONMENTAL DIVISION FORT DRUM, NEW YORK	SECTION
Barbur		TORT DROW, NEW TORK	西 岜
(金)(1)(金)(金)			
的。"别是' 多 "	A LANGE TO THE PARTY OF THE PAR		
全个大大	>/应着/和		
THE REPORT OF THE PARTY OF THE			



(PAGE 1 OF 2)

FIRST NAME:		Mary					
MIDDLE NAME: C		C			AND MINO		
LAST NAME	E:	Barbı	ır				
MAIDEN NA	AME:					11/4	
BIRT	TH DA	TE:	DE	EATH DATE:			
DAY:			Day:	8		S. 13	
MONTH:			MONTH:	February		S DIED SKALLS	
YEAR:			YEAR:	1910		LEB 8.1910	
			AGE:		A TOTAL	E SOYKS IN OS LEZ AND THE	
YEARS:	90	Mo	ONTHS: 11	DAYS: 25			
GENDER:		F				THE TRANSPORT OF THE PARTY OF T	
EPITAPH OF SCRIPT:	?			R / DIED / Feb. 8, 5. 11MOS. 25DAYS.		这个人们是	
					Map / Marker ID:	QUA031	
					Individual Plot ID:	QUA031	
					GPS (wgs84-18N)	lat: N44° 3' 0.233" long: W75° 46' 26.591	
					Cemetery:	Quaker, Slocum - Child, Rappell	
EPITAPH OF	₹				Context:	Contiguous	
SCRIPT (CC	ONT):				Plot Placement:	In Rows	
					Grade Slope:	Cross Slope	
					Exposure:	Open	
					Plot Accessories:	_	
					General Comments:	-	
Military M							
Marker Plot		_					
Marker Desc		n Hea	dstone				
Family Plot		-					
Family Plot	Name				Additional Information:		
Associated Markers, IDs:		QUA	A032		information.		
(for this indi	vidual	1)					
Associated Individuals,	IDs:	QUA	A028, QUA029)	References:		
(other indivi	duals)						

Marker ID:	QUA031

Warker ID.	(FAGE Z	OF 2)	CULTURAL RESOURCE
Mary	C	PUBLIC WORKS ENVIRONMENTAL DIVISIO	SECTION
Barbur		FORT DRUM, NEW YORK	G 1 1 1 1 1





(PAGE 1 OF 2)

FIRST NAME.						
MIDDLE NAME	::					METALONS DESCRIPTION
LAST NAME: Barbur						
MAIDEN NAME	I:					TO THE WAY OF THE PARTY OF THE
BIRTH L	DATE	:	DEA	TH DATE:		
Day:			Day:		MAN TO STATE OF THE STATE OF TH	
MONTH:			Month:			
YEAR:			YEAR:			
		AGE:				
YEARS:		MONTH	MONTHS: DAYS:		Series Ville	
GENDER:						MATERIAL STATES
EPITAPH OR SCRIPT:		(none)				这一些
					Map / Marker ID:	QUA032
					Individual Plot ID:	QUA032
					GPS (wgs84-18N)	lat: N44° 3' 0.192" long: W75° 46' 26.515
					Cemetery:	Quaker, Slocum - Child, Rappell
EPITAPH OR					Context:	Contiguous
SCRIPT (CONT)):				Plot Placement:	In Rows
					Grade Slope:	Cross Slope
					Exposure:	Open
					Plot Accessories:	-
					General Comments:	-
MILITARY MARK						
Marker Plot Typ		Single				
Marker Descrip		Footstone				
Family Plot ID:		_				
Family Plot Nar					Additional Information:	
Associated Markers, IDs:		QUA031			miormation.	
(for this individ	ual)					
Associated Individuals, IDs	s:				References:	
(other individua	ıls)					

Marker ID: QUA032 (PAG

(PAGE 2 OF 2)

C	ULTURAL RESOURCES
BLIC WORKS NMENTAL DIVISION DRUM, NEW YORK	SECTION

		PUBLIC WORKS ENVIRONMENTAL DIVISION	SECTION
arbur		FORT DRUM, NEW YORK	国星
NEAS TO AND MEN			
	大公 (金拉5)		
	15-14-78		
C W Con			
	不太的		




(Page 1 of 2)

国国	FORT DRUM, NEW YORK					
FIRST NAME:	ME: Mercy					ACY U.
MIDDLE NAME: Jane						Stronglynd, The San St.
LAST NAME: Burdick						Willram & Rechell Street
MAIDEN NAME:						BURBIOK, TEN
BIRTH DA	TE:	DEA	TH DATE:			died in the
DAY:		DAY: 2	26 PAY:			- 100 100 100 100 100 100 100 100 100 10
MONTH:	Mo	MONTH: November		45 77.5	A STATE OF THE STA	
YEAR:	Y	EAR:	1865		160	
	AGE:				1.50	
YEARS: 18	MONTHS:	6	DAYS:	1	TAKE	
GENDER:	F				Ę	
EPITAPH OR SCRIPT:	(SE face) MEI / William &	Rachel	/ BURDICI	K / died		为这支 数 数区区
	/ NOV. 26, 19 / & 1 day	.865, / A	AE 18 years	6 mos	Map / Marker ID:	QUA033
	,,				Individual Plot ID:	QUA033
					GPS (wgs84-18N)	lat: N44° 3' 0.316" long: W75° 46' 26.508
					Cemetery:	Quaker, Slocum - Child, Rappell
Epitaph or	(NW face) M	ERCY I	ANE / Goo	i	Context:	Contiguous
SCRIPT (CONT):	(illegible)	as a	to her / to l	blo	Plot Placement:	In Rows
	on this cold . brighter place				Grade Slope:	Cross Slope
	heavenly				Exposure:	Open
					Plot Accessories:	_
					General Comments:	-
Military Marke	R _					
Marker Plot Type:						
Marker Descriptio	n Headstone					
Family Plot ID:	-					
Family Plot Name					Additional	
Associated Markers, IDs:	QUA034				Information:	
for this individua						
Associated Individuals, IDs:	QUA035, QU	UA037			References:	
(other individuals)						

Marker ID: QUA033

Mercy	Jane	PUBLIC WORKS
4		ENVIRONMENTAL DIVI
Burdiels		FORT DRUM, NEW YO







量 量	PUBLIC WORKS, ENVIRONMENTAL DIVISI FORT DRUM, NEW YORK	ON	
FIRST NAME:		100	
MIDDLE NAME:			AND DESCRIPTION OF THE PROPERTY OF THE PROPERT
LAST NAME:	Burdick		
MAIDEN NAME:			
BIRTH DAT	TE: DEATH DATE:)%A	
DAY:	DAY:	XV	
MONTH:	MONTH:	The state of the s	
YEAR:	YEAR:		
	AGE:		
YEARS:	MONTHS: DAYS:		
GENDER:			
EPITAPH OR SCRIPT:	M. J. B.		
		Map / Marker ID:	QUA034
		Individual Plot ID:	QUA034
		GPS (wgs84-18N)	lat: N44° 3' 0.283" long: W75° 46' 26.439
		Cemetery:	Quaker, Slocum - Child, Rappell
Epitaph or		Context:	Contiguous
SCRIPT (CONT):		Plot Placement:	In Rows
		Grade Slope:	Cross Slope
		Exposure:	Open
		Plot Accessories:	-
		General Comments:	-
Military Marker	₹ -		
Marker Plot Type:	Single		
Marker Description	1 Footstone		
Family Plot ID:	-		
Family Plot Name:		Additional	
Associated Markers, IDs:	QUA033	Information:	
for this individual)		
Associated Individuals, IDs:		References:	
(other individuals)			

Marker ID: QUA034 (PAGE 2 OF 2)

PUBLIC WORKS
ENVIRONMENTAL DIVISION
FORT DRUM, NEW YORK



Burdick






(PAGE 1 OF 2)

FIRST NAME	:: F	Rachel				
MIDDLE NAM	ME:					
LAST NAME:	: E	Burdick				CONTRACT OF THE PARTY OF THE PA
MAIDEN NAN	ME:					
BIRTH	H DAT	E:	DE	ATH DATE:		District Control
DAY:			DAY:	5		MIE . The same
MONTH:			MONTH:	October	The state of	C. BURNICK
YEAR:			YEAR:	1864		DIED
		AGE	<u> </u>		CONTRACTOR OF THE PROPERTY OF	M.5"D.1864
YEARS: 5	51	MONTH	HS: 8	Days: 23		1 11.8 lt. 23 dt 34 1
GENDER:		F				
EPITAPH OR				OF / WM. C.		第三人名 拉克格兰
SCRIPT:			K / DIED , E. 51 y. 8m	/ 10th M. 5th D. . 23d.	March Met 1988	
		,	<i>y</i>		Map / Marker ID:	QUA035
					Individual Plot ID:	QUA035
					GPS (wgs84-18N)	lat: N44° 3' 0.345" long: W75° 46' 26.481
					Cemetery:	Quaker, Slocum - Child, Rappell
EPITAPH OR					Context:	Contiguous
SCRIPT (CON	NT):				Plot Placement:	In Rows
					Grade Slope:	Cross Slope
					Exposure:	Open
					Plot Accessories:	-
					General Comments:	-
MILITARY MA	RKER	-				
Marker Plot T	Гуре:	Single				
Marker Descri	ription	Headstone				
Family Plot II	D:	-				
Family Plot N	Vame:				Additional	
Associated Markers, IDs:		QUA036	i		Information:	
(for this indivi	ridual)					
Associated Individuals, II	Ds:	QUA033	, QUA037		References:	
(other individu	uals)					

Marker ID: QUA035

	CULTURAL RESOURCE
PUBLIC WORKS ENVIRONMENTAL DIVISI FORT DRUM, NEW YORI	m 6 1 1 1 1 -

Rachel	






(PAGE 1 OF 2)

FIRST NAME.										
MIDDLE NAME	•					No. of States	10 10 10			
LAST NAME:	Bu	rdick			6 1/2 1/5	ANTERIOR STATE OF THE PARTY OF				
MAIDEN NAME	::					70 70				
BIRTH L	DATE:		DEA	TH DATE:						
Day:			Day:			and the H	S DOWN			
MONTH:		N	MONTH:							
YEAR:			YEAR:							
		AGE:								
YEARS:		MONTHS	5:	DAYS:		MA	A THAT			
GENDER:						1	外人生			
EPITAPH OR SCRIPT:	R	К. В.								
					Map / Marker ID:	QUA036				
					Individual Plot ID:	QUA036				
					GPS (wgs84-18N)	lat: N44° 3' 0.311" long: W75° 46' 26.414				
					Cemetery:	Quaker, Slocum - C	Child, Rappell			
EPITAPH OR					Context:	Contiguous				
SCRIPT (CONT)):				Plot Placement:	In Rows				
					Grade Slope:	Cross Slope				
					Exposure:	Open				
					Plot Accessories:	-				
					General Comments:	-				
MILITARY MARK										
Marker Plot Typ		Single								
Marker Descript		Footstone								
Family Plot ID:										
Family Plot Nar	ne:				Additional					
Associated Markers, IDs:	C	QUA035		Information:						
(for this individual)	ual)									
Associated Individuals, IDs):				References:					
(other individua	ls)									

Marker ID: QUA036

	CULTURAL RESOURCES
PUBLIC WORKS	SECTION
RONMENTAL DIVISION RT DRUM, NEW YORK	夏 四月3

Dundial		





(PAGE 1 OF 2)

FIRST NAME:	William				
MIDDLE NAME:	C				
LAST NAME:	Burdick				CATTON AND AND AND AND AND AND AND AND AND AN
MAIDEN NAME:					Christian Contraction of the Con
BIRTH DA	ATE:	DE.	ATH DATE:		学
DAY:		Day:	7		
MONTH:		MONTH:	January	100	DIED IN
YEAR:		YEAR:	1856		M. J. U. 1856. P.
YEARS: 47	AGI Monti		DAYS: 7		
		нэ. з	DATS. /		
GENDER:	M				经格别公司公司 经公理
EPITAPH OR SCRIPT:			DICK / DIED / 1st 47y. 3m. 7d.	1924	技测定可以表示
				Map / Marker ID:	QUA037
				Individual Plot ID:	QUA037
				GPS (wgs84-18N)	lat: N44° 3' 0.371" long: W75° 46' 26.449
				Cemetery:	Quaker, Slocum - Child, Rappell
EPITAPH OR				Context:	Contiguous
SCRIPT (CONT):				Plot Placement:	In Rows
				Grade Slope:	Cross Slope
				Exposure:	Open
				Plot Accessories:	-
				General Comments:	-
MILITARY MARKE					
Marker Plot Type					
Marker Description	on Headstor	ne			
Family Plot ID:	-				
Family Plot Name				Additional Information:	
Associated Markers, IDs:	QUA038	3		miormation:	
(for this individua	al)				
Associated Individuals, IDs:	QUA033	3, QUA035		References:	
(other individuals)				

Marker ID: QUA037


William

(Page 2 of 2)

C

PUBLIC WORKS
ENVIRONMENTAL DIVISION
EODT DDIIM NEW VODK








(PAGE 1 OF 2)

	PUBLIC WORKS, ENVIRO FORT DRUM, N			
FIRST NAME:			6	
MIDDLE NAME:				
LAST NAME:	Burdick		A PAGE	
MAIDEN NAME:				
BIRTH DA	TE: DEAT	TH DATE:		
Day:	Day:			
MONTH:	MONTH:			
YEAR:	YEAR:			
	AGE:			
YEARS:	MONTHS:	DAYS:	7	
GENDER:				
EPITAPH OR SCRIPT:	W. C. B.			
			Map / Marker ID:	QUA038
			Individual Plot ID:	QUA038
			GPS (wgs84-18N)	lat: N44° 3' 0.335" long: W75° 46' 26.389
			Cemetery:	Quaker, Slocum - Child, Rappell
Epitaph or			Context:	Contiguous
SCRIPT (CONT):			Plot Placement:	In Rows
			Grade Slope:	Cross Slope
			Exposure:	Open
			Plot Accessories:	-
			General Comments:	-
Military Markei	-			
Marker Plot Type:	Single			
Marker Description	Footstone			
Family Plot ID:	-			
Family Plot Name:			Additional	
Associated Markers, IDs:	QUA037		Information:	
(for this individual)			
Associated Individuals, IDs:			References:	
(other individuals)				

	_	CEMETERY INTEREST FOR
Marker ID:	QUA038	(Page 2 of 2)








(Page 1 of 2)

FIRST N	IAME:	S	Sarah						4 E	Contract of the Contract of th							
Middle	NAME	ME: E															
LAST N	Roberts									3	5 = 1	00	N.				
Maiden	NAME	:											N				
Ε	BIRTH E	DATI	E.		\mathcal{L}	EATH L	DATE:				$\mathbf{k}_{\mathbf{k}}^{\dagger}$. Z.	Q E.	TREE	P S		
DAY					Day:	18					\mathcal{U}_{1}		1	TEE.	on the		74
Mont	н:				Month	H: May				8		17		1/2.	1120		
YEAR	2:				YEAR:	1864					0 /		-1	864	TI- vic		
				AGE.									1/2-		$\langle V \rangle$		V
YEARS	5: 6		Мс	HTMC	10		AYS:	15			47.1	FR	37				
GENDER	:		F									3/1/2		· · · · · · · · · · · · · · · · · · ·		1	7.
EPITAPH SCRIPT:	OR		SAR	AH E		of / S.	& E. /	Roberts			WAY:						
			/ died / the 18th day of / the 5th mo. / 1864 / Aged 6yrs. 10mos. / & 15 days.						Map / N	Marker ID:	QUA0	39					
				, ,	,		,	J	Individ	lual Plot ID:	QUA0	39					
									GPS (w	vgs84-18N)	lat: N4	4° 3' 0.1	93"	long:	W75°	46' 2	6.805
									Cemete	ry:	Quaker, Slocum - Child, Rappell						
EPITAPH	OR								Context	t :	Contiguous						
SCRIPT ((Cont)):							Plot Pla	cement:	In Rows						
									Grade S	Slope:	Positive						
									Exposu	re:	Open						
									Plot Ac	cessories:	-						
									General	Comments:	-						
MILITAR'			-														
Marker F			Sing														
Marker I	Descript	tion	Head	lstone	e												
Family P	lot ID:		-														
Family P	lot Nan	ne:							Additio								
Associated Markers, IDs:						Information:											
for this i	individu	ual)															
Associate ndividua other inc	als, IDs		QUA	∆040a	a, QUA()40b			Referen	ices:							
other III	ai vidua	10)															

Marker ID: QUA039

Sarah	E	PUBLIC WORKS			
		ENVIRONMENTAL DIVISION			
Roberts		FORT DRUM, NEW YORK			







(PAGE 1 OF 2)

FIRST NAME:	Eunice		
MIDDLE NAME:			
LAST NAME:	Roberts		
MAIDEN NAME:			ESTIBLIES .
BIRTH DA	TE: DEATH DATE	E:	ALL BOOK OF THE REAL PROPERTY
DAY:	DAY:	TATE OF THE	TEPHEN AUBER
MONTH:	MONTH:		1814-1898
YEAR: 1816	YEAR:		EUNICE, HIS WIFE
YEARS:	AGE: MONTHS: Days		1816 —
GENDER:	F		mm 5 A 3 A 3 A 3 A 3 A 3 A 3 A 3 A 3 A 3 A
EPITAPH OR SCRIPT:	ROBERTS (top) / STEPHEN / 1814 - 1898 / EUNICE, HIS		
	1816 - (blank)	Map / Marker ID:	QUA040
		Individual Plot ID:	QUA040b
		GPS (wgs84-18N)	lat: N44° 3' 0.251" long: W75° 46' 26.759
		Cemetery:	Quaker, Slocum - Child, Rappell
EPITAPH OR		Context:	Contiguous
SCRIPT (CONT):		Plot Placement:	In Rows
		Grade Slope:	Positive
		Exposure:	Open
		Plot Accessories:	-
		General Comments:	-
MILITARY MARKE			
Marker Plot Type			
Marker Description	on Headstone		
Family Plot ID:	-		
Family Plot Name	:	Additional Information:	
Associated Markers, IDs:	-	information.	
(for this individua			
Associated Individuals, IDs:	QUA040a, QUA039	References:	
(other individuals)		

Marker ID: QUA040

Eunice

PUBLIC WORKS
ENVIRONMENTAL DIVISION
FORT DRUM, NEW YORK








(PAGE 1 OF 2)

FIRST INAM	ΛE:	Stephen				
MIDDLE N	AME:					
LAST NAME: Roberts						Marie Care Care Care Care Care Care Care Car
MAIDEN NAME:						-EXTERINE)
BIR	TH DA	TE:	DE	ATH DATE:	4 12	The state of the s
DAY:			Day:		a de la companya de l	TEPHEN HUBER
MONTH:			MONTH:		TAX VICE Y	18[4-1898
YEAR:	1814		YEAR:	1898		EUNICE, HIS WIFE
YEARS:	84	AGE MONTH		DAYS:		1816 —
GENDER:		M			42 ILX	
EPITAPH OF SCRIPT:	R	/ 1814 - 1	898 / EUN	TEPHEN ROBERTS NICE, HIS WIFE /	至到太市	
		1816 - (bla	ank)		Map / Marker ID:	QUA040
					Individual Plot ID:	QUA040a
					GPS (wgs84-18N)	lat: N44° 3' 0.251" long: W75° 46' 26.759
					Cemetery:	Quaker, Slocum - Child, Rappell
ЕРІТАРН ОІ	R				Context:	Contiguous
SCRIPT (CO	:(TNC				Plot Placement:	In Rows
					Grade Slope:	Positive
					Exposure:	Open
					Plot Accessories:	-
N. A. C.					General Comments:	-
MILITARY M						
Marker Plot						
		n Headston	e			
Family Plot		-]	
Family Plot Name:			Additional Information:			
Associated Markers, ID	Os:	-				
(for this ind	ividua	1)				
Associated Individuals,	, IDs:	QUA0401	b, QUA03	9	References:	
(other indiv	iduals))				

Marker ID:	QUA040	(Page 2 of 2)

Stephen	PUBLIC WORKS ENVIRONMENTAL DIVISIO
Roberts	FORT DRUM, NEW YORK








(PAGE 1 OF 2)

FIRST NAME:	Pheb	e			
MIDDLE NAME: B					
LAST NAME: Hart					
MAIDEN NAME:					了了一个一个一个一个一个一个一个一个一个一个一个一个一个一个一个一个一个一个一
BIRTH DA	TE:	DE	ATH DATE:		
DAY:		DAY:	5		CONTINETER
MONTH:		MONTH:	June	Z kal	ORRET BERGERSA
YEAR:		YEAR:	1863	6	W S DISCO
		AGE:		L	527 F. 20 A. 1986
YEARS: 52	Mo	ONTHS: 0	Days: 29	- KeV L	
GENDER:	F			Print.	
EPITAPH OR SCRIPT:	HAF	RT / DIED / 6t	OF / GEORGE B. h M. 5th D. 1863		元次为人 人
	AE.	52 yrs. 29ds.		Map / Marker ID:	QUA041
				Individual Plot ID:	QUA041
				GPS (wgs84-18N)	lat: N44° 3' 0.443" long: W75° 46' 26.578
				Cemetery:	Quaker, Slocum - Child, Rappell
EPITAPH OR				Context:	Contiguous
SCRIPT (CONT):				Plot Placement:	In Rows
				Grade Slope:	Positive
				Exposure:	Open
				Plot Accessories:	-
				General Comments:	-
MILITARY MARKEI	₹ -				
Marker Plot Type:	Sing	gle			
Marker Description	n Head	dstone			
Family Plot ID:	-				
Family Plot Name				Additional	
Associated Markers, IDs:		A042		Information:	
(for this individual	.)				
Associated Individuals, IDs: (other individuals)		A043		References:	

Marker ID: QUA041

Phebe	В	PUBLIC WORKS
		ENVIRONMENTAL DIVISION
Hart		FORT DRUM, NEW YORK








富公司	FORT DRUM, NEW YORK		V 1900
FIRST NAME:			
MIDDLE NAME:		> 2	
LAST NAME:	Hart		
MAIDEN NAME:			
BIRTH DAT	TE: DEATH DATE:	37.	
Day:	DAY:		83
MONTH:	MONTH:		
YEAR:	YEAR:		
	AGE:		
YEARS:	MONTHS: DAYS:		
GENDER:		V	
EPITAPH OR SCRIPT:	P. B. H.		
		Map / Marker ID:	QUA042
		Individual Plot ID:	QUA042
		GPS (wgs84-18N)	lat: N44° 3' 0.409" long: W75° 46' 26.503
		Cemetery:	Quaker, Slocum - Child, Rappell
EPITAPH OR		Context:	Contiguous
SCRIPT (CONT):		Plot Placement:	In Rows
		Grade Slope:	Positive
		Exposure:	Open
		Plot Accessories:	-
		General Comments:	-
MILITARY MARKER	2 _		
Marker Plot Type:	Single		
Marker Description	Footstone		
Family Plot ID:	-		
Family Plot Name:		Additional	
Associated Markers, IDs:	QUA041	Information:	
for this individual			
Associated ndividuals, IDs:		References:	
other individuals)			

Marker ID: QUA042

PUBLIC WORKS
ENVIRONMENTAL DIVISION
FORT DRUM, NEW YORK








(Page 1 of 2)

FIRST NAM	1E:	Georg	ge						
MIDDLE NA	AME:	В					+ 2 + 2	对旧学	
LAST NAM	E:	Hart		to William by		PE			
MAIDEN NA	AME:								
BIR	TH DA	TE:		DEA	ATH DATE:		""	CHE IN	
DAY:				Day:	4			(0)	3 2 1
MONTH:			M	IONTH:	January			DIED	1994
YEAR:			`	YEAR:	1884			SC. WIUN THE TUN.	1884
			AGE:					24 DAYS.	ARS.
YEARS:	77	Mo	ONTHS:	0	Days:	24		of Date.	
GENDER:		M					在是新型量		
EPITAPH OF SCRIPT:	7				/ DIED / 1 .GED / 77 \		一种个人		The Marie
		24 D	DAYS				Map / Marker ID:	QUA043	
							Individual Plot ID:	QUA043	
							GPS (wgs84-18N)	lat: N44° 3' 0.475"	long: W75° 46' 26.557
							Cemetery:	Quaker, Slocum - Child, Rappell	
ЕРІТАРН ОГ	>						Context:	Contiguous	
SCRIPT (CC							Plot Placement:	In Rows	
							Grade Slope:	Positive	
							Exposure:	Tree Overhang and	Encroaching Vegetation
							Plot Accessories:	-	
							General Comments:	-	
MILITARY M	IARKE	R -							
Marker Plot	Type	: Sing	Single						
Marker Des	criptic	n Hea	Headstone						
Family Plot	ID:	-							
Family Plot	Name	2:					Additional		
Associated Markers, ID	s:	QUA	A044				Information:		
(for this indi	ividua	1)							
Associated Individuals,			A041				References:		
(other indivi	iduais)							

Marker ID: QUA043

George	В	PUBLIC WORKS
		ENVIRONMENTAL DIVISION
Hart		FORT DRUM, NEW YORK








(PAGE 1 OF 2)

FIRST NAME.								
MIDDLE NAM	E:					AVE WATER		
LAST NAME:	Н	lart					A STATE OF THE STA	
Maiden Nam	IE:							
BIRTH	DATE	<u> </u>	DEA	ATH DATE:		NI ASS		
DAY:			Day:			医发展		
MONTH:		1	MONTH:					
YEAR:			YEAR:			Mary Mary		
		AGE:					V (Value of the second
YEARS:		MONTHS	5:	DAYS:				
GENDER:								
EPITAPH OR SCRIPT:		G. B. H.						
						Map / Marker ID:	QUA044	
						Individual Plot ID:	QUA044	
						GPS (wgs84-18N)	lat: N44° 3' 0.438"	long: W75° 46' 26.472
						Cemetery:	Quaker, Slocum - Cl	hild, Rappell
EPITAPH OR						Context:	Contiguous	
SCRIPT (CON-	т):					Plot Placement:	In Rows	
						Grade Slope:	Positive	
						Exposure:	Tree Overhang and	Encroaching Vegetation
						Plot Accessories:	-	
						General Comments:	-	
MILITARY MAR		-						
Marker Plot Ty	ype:	Single						
Marker Descrip	ption	Footstone						
Family Plot ID):	-						
Family Plot Na	ame:					Additional		
Associated Markers, IDs:		QUA043				Information:		
(for this individual)	dual)							
Associated Individuals, ID	S:					References:		
(other individu	ials)							

Marker ID: QUA044

	CULTURAL RESOURCE
PUBLIC WORKS ENVIRONMENTAL DIVISIO FORT DRUM, NEW YORK	- C






(PAGE 1 OF 2)

FIRST INAN	ΛΕ:	Azubah					
MIDDLE N	AME:	J				· · · · · · · · · · · · · · · · · · ·	
LAST NAME: Gardner							
MAIDEN N	AME:				10000000000000000000000000000000000000		
BIR	TH DA	TE:	DE.	ATH DATE:	17	UBAH' IRA	
Day:			DAY:			RDNER GARDNER	
MONTH:			MONTH:		La Company of the Com	2-1889 1830-1316	
YEAR:	1822		YEAR:	1889			
YEARS:	67	AGE Month		DAYS:			
GENDER:		F					
EPITAPH OI SCRIPT:	R	1822 - 18	89 / (NE h				
		GARDIN	ER / 1830	- 1916	Map / Marker ID:	QUA045	
					Individual Plot ID:	QUA045a	
					GPS (wgs84-18N)	lat: N44° 3' 0.221" long: W75° 46' 26.968	
					Cemetery:	Quaker, Slocum - Child, Rappell	
ЕРІТАРН ОІ	R				Context:	Contiguous	
SCRIPT (CO	:(TNC				Plot Placement:	In Rows	
					Grade Slope:	Cross Slope	
					Exposure:	Open	
					Plot Accessories:	Flags	
					General Comments:	Likely same Azubah as QUA046, given name relation, and location.	
MILITARY M		· 0/				retation, and recution.	
Marker Plot							
Marker Des		n Headstor	ne				
Family Plot		-					
Family Plot	Name	»:			Additional Information:		
Associated Markers, ID	Os:	QUA046	,		miormation:		
(for this ind	ividua	1)					
Associated Individuals,	IDs:	QUA045	ib		References:		
(other indiv	iduals))					

	İ
Marker ID:	QUA045

Azubah	J	PUBLIC WORKS
	<u> </u>	ENVIRONMENTAL DIVISION
Cardner		FORT DRUM, NEW YORK







(PAGE 1 OF 2)

FIRST INAM	/IE.	Ira					
MIDDLE NA	AME:						《基本文化》、「这个 企物的文件》
LAST NAME: Gardner							
MAIDEN N.	AME:					以多大量	TO A TOWN THE PARTY OF THE PART
BIR	TH DA	TE:		DE	ATH DATE:	17	UBAH JIRA
DAY:				Day:		THE SHAPE OF THE PERSON OF THE	RDNER GARDNER
MONTH:				Month:		THE PROPERTY OF THE PARTY OF TH	2-1889 1830-1916
YEAR:	1830			YEAR:	1916		
			AGE:	•			
YEARS:	86	Mo	HTNC	S:	Days:		65 1 1 1 1 1 1 1 1 1 1 1 1 1 1 1 1 1 1 1
GENDER:		M					
EPITAPH OF SCRIPT:	R				I J. / GARDNER /		
SCIMI I.				9 / (NE n R / 1830	alf) IRA / - 1916	Man / Mankay ID:	OTIA 045
						Map / Marker ID:	QUA045
						Individual Plot ID:	
						GPS (wgs84-18N)	lat: N44° 3' 0.221" long: W75° 46' 26.968
						Cemetery:	Quaker, Slocum - Child, Rappell
EPITAPH OF						Context:	Contiguous
SCRIPT (CO	JNT):					Plot Placement:	In Rows
						Grade Slope:	Cross Slope
						Exposure:	Open
						Plot Accessories:	Flags
Military M	ANDRE	P (flac	~)			General Comments:	Likely same Azubah as QUA046, given name relation, and location.
Marker Plot			Double				
	• •						
Marker Des		п пеас	ustone				
Family Plot		-					
Family Plot	Name		1016			Additional Information:	
Associated Markers, ID	Os:	QUA	A 046				
(for this ind	ividua	1)					
Associated Individuals,	IDs:	QUA	A 045a	l		References:	
(other indiv	iduals))					

Marker ID:	QUA045

	CULTURAL F
PUBLIC WORKS	SECT
ENVIRONMENTAL DIVISION	屋5一
FORT DRUM, NEW YORK	星

CU	LTURAL RESOURCES
SION RK	SECTION

Ira	
Gardner	




(PAGE 1 OF 2)

FIRST NAME:	Azubah		
MIDDLE NAME:	Jane	RESIDENCE SERVICES	
LAST NAME:	AST NAME: Gardner		
MAIDEN NAME:		A PERSON	
BIRTH DA			
DAY:	DAY:		William Control
MONTH:	MONTH:		
YEAR:	YEAR:		lucto of
V	AGE:		R. GABUNES AND S
YEARS:	MONTHS: DAYS:		
GENDER:		The state of the s	
EPITAPH OR SCRIPT:	AZUBAH JANE, / Wife of / IRA GARDNER / DIED / (illegible)	SIN TO SERVICE STATES	
		Map / Marker ID:	QUA046
		Individual Plot ID:	QUA046
		GPS (wgs84-18N)	lat: N44° 3' 0.244" long: W75° 46' 26.952
		Cemetery:	Quaker, Slocum - Child, Rappell
EPITAPH OR		Context:	Contiguous
SCRIPT (CONT):		Plot Placement:	In Rows
		Grade Slope:	Cross Slope
		Exposure:	Open
		Plot Accessories:	-
		General Comments:	Likely same Azubah as QUA045, given name relation, and location.
MILITARY MARKEI			and recurrent
Marker Plot Type:	-		
Marker Description	Headstone		
Family Plot ID:	-		
Family Plot Name		Additional Information:	
Associated Markers, IDs:	QUA047, QUA045	inormation.	
(for this individual)		
Associated Individuals, IDs:	QUA045b	References:	
(other individuals)			

Marker ID: QUA046

Azubah	Iane	PUBLIC WORKS
	/	ENVIRONMENTAL DIVISION
Gardner		FORT DRUM, NEW YORK







量四次	PU			ONMENTAL DIVISION NEW YORK	/B30—I3	16 M. II	Maria Carlo	
FIRST NAMI	E:				1	lienof	NAME OF THE PERSON OF THE PERS	
MIDDLE NA	ME:							
LAST NAME	LAST NAME: Gardner			714	SACHE ET	A THE STATE OF		
MAIDEN NA	ME:						()	
BIRT	тн Dati	E:	DEA	ATH DATE:	17 1/2		COLUMN TO A STATE OF THE STATE	ii)
DAY:			DAY:		(ii)			
MONTH:			Month:				医抗发炎 的	
YEAR:			YEAR:			W HER IN	人意识学们	X
YEARS:		AGE:		Days:		NYMA	心為其	
GENDER:						SALMUN.	WAY Z	E
EPITAPH OR SCRIPT:		(none)						
					Map / Marker ID:	QUA047		
					Individual Plot ID:	QUA047		
					GPS (wgs84-18N)	lat: N44° 3' 0.200" 1	ong: W75° 46' 26.87	1
					Cemetery:	Quaker, Slocum - Chi	ild, Rappell	
Epitaph or					Context:	Contiguous		
SCRIPT (CO					Plot Placement:	In Rows		
					Grade Slope:	Cross Slope		
					Exposure:	Open		
					Plot Accessories:	-		
					General Comments:	-		
Military Ma								
Marker Plot		Single						
Marker Desc	ription	Footstone						
Family Plot I	ID:	-						
Family Plot I	Name:				Additional			
Associated Markers, IDs	s:	QUA046			Information:			
(for this indiv	vidual)							
Associated Individuals, l	IDs:				References:			
(other individ	duals)							

Marker ID: QUA047 (PAGE 2 OF 2)

CU	LTURAL RESOURCES
SION RK	SECTION





(PAGE 1 OF 2)

FIRST NAME:	J				
MIDDLE NAME:					
LAST NAME:	P				
MAIDEN NAME:					
BIRTH D.	ATE:	DE	TATH DATE:	The same of	TO SECULIAR SECTION OF THE SECTION O
DAY:		DAY:			是一个一个一个一个一个一个一个一个一个一个一个一个一个一个一个一个一个一个一个
MONTH:		MONTH:			
YEAR:		YEAR:		注意	
YEARS:	Me	<i>AGE:</i> ONTHS:	Days:		
GENDER:				A 14	LEE VALUE
EPITAPH OR	(ille	gible / missing	<u>(</u> ;)	7 7 12 19 18	
SCRIPT:			,		
				Map / Marker ID:	QUA048
				Individual Plot ID:	QUA048
				GPS (wgs84-18N)	lat: N44° 3' 0.333" long: W75° 46' 26.858
				Cemetery:	Quaker, Slocum - Child, Rappell
EPITAPH OR				Context:	Contiguous
SCRIPT (CONT):				Plot Placement:	In Rows
				Grade Slope:	Cross Slope
				Exposure:	Open
				Plot Accessories:	-
				General Comments:	Primary Element Missing. Initials Derived from Footstone.
MILITARY MARKI					
Marker Plot Type		-			
Marker Descripti	on Fou	ndation			
Family Plot ID:	-				
Family Plot Nam				Additional Information:	
Associated Markers, IDs:	QUA	A049		information.	
(for this individu	al)				
Associated Individuals, IDs:				References:	
(other individuals	s)				

	CEMETERY INTEREST FORM	1	屋
Marker ID: QUA048	(PAGE 2 OF 2)	CU	ULTURAL RESOURCES
J		PUBLIC WORKS ENVIRONMENTAL DIVISION	SECTION
P		FORT DRUM, NEW YORK	屋



(Page 1 of 2)

邑	FORT DRUM, I	NEW YORK		这个"不,不多",他是代本的方法。		
FIRST NAME:				国公共人工市产生的 。从		
MIDDLE NAME:						
LAST NAME: P				A MILES EN LINES DE LA CONTRACTOR DE LA		
MAIDEN NAME:						
BIRTH DATE	DEA	TH DATE:				
DAY:	Day:		*AU			
MONTH:	MONTH:		20			
YEAR:	YEAR:					
	AGE:					
YEARS:	MONTHS:	Days:		元》(1984)		
GENDER:						
EPITAPH OR SCRIPT:	J. P.					
			Map / Marker ID:	QUA049		
			Individual Plot ID:	QUA049		
			GPS (wgs84-18N)	lat: N44° 3' 0.300" long: W75° 46' 26.784		
			Cemetery:	Quaker, Slocum - Child, Rappell		
EPITAPH OR			Context:	Contiguous		
SCRIPT (CONT):			Plot Placement:	In Rows		
			Grade Slope:	Cross Slope		
			Exposure:	Open		
			Plot Accessories:	-		
			General Comments:	-		
MILITARY MARKER						
Marker Plot Type:	Single					
Marker Description	Footstone					
Family Plot ID:	-					
Family Plot Name:			Additional Information:			
Associated Markers, IDs:	QUA048	QUA048				
for this individual)						
Associated ndividuals, IDs:			References:			
other individuals)						

Marker ID:	QUA049	(Page 2 of 2)

CU	LTURAL RESOURCES
SION RK	SECTION





(Page 1 of 2)

PUBLIC WORKS ENVIRONMENTAL DIVISION

屋(点)屋	TOBLIC		I, NEW YORK	151011	No.	Marie Sales Marie	Maria Sa
FIRST NAME:	David	1			A	· 公司	
MIDDLE NAME:						A COM	
LAST NAME:	Gardı	ner					National Parties
MAIDEN NAME:							
BIRTH DA	ATE:	D	ЕАТН ДАТЕ:				经 提供
DAY:		DAY:	16			Fig. Co.	174
MONTH:		Month	: April			Ed au 3	192, ft.
YEAR:		YEAR:	1871				I SOL
		AGE:					bear.
YEARS: 64	Mo	ONTHS: 3	DAYS: 18				A DK 45
GENDER:	M						
EPITAPH OR SCRIPT:		VID GARDNE L, / AE. 64 ys 3	ER / died / April Bms & 18 ds	16,			
					Map / Marker ID:	QUA050	
					Individual Plot ID:	QUA050	
					GPS (wgs84-18N)	lat: N44° 3' 0.368"	long: W75° 46' 26.823
					Cemetery:	Quaker, Slocum - C	nild, Rappell
Epitaph or					Context:	Contiguous	
SCRIPT (CONT):]	Plot Placement:	In Rows	
					Grade Slope:	Cross Slope	
]	Exposure:	Open	
]	Plot Accessories:	-	
					General Comments:	-	
Military Marke							
Marker Plot Type							
Marker Description	on Hea	dstone					
Family Plot ID:	-						
Family Plot Name	e:				Additional		
Associated Markers, IDs:	QUA	A051			Information:		
(for this individua	al)						
Associated Individuals, IDs:					References:		
(other individuals	s)						

Marker ID: QUA050

PUBLIC WORKS
ENVIRONMENTAL DIVISION
FORT DRIM NEW YORK



David	FNVIR
Gardner	ENVIR FORT



(PAGE 1 OF 2)

FIRST NAME.								
MIDDLE NAME	:					141777334	2. 种类型特别的表数分	
LAST NAME:	Gardner				新			
MAIDEN NAME	Ξ:					元	a	
BIRTH L	DATE:		DEA	TH DATE:				
DAY:			Day:					
MONTH:		M	MONTH:			是是是		1/3
YEAR:		Y	YEAR:			NA.	人	1
		AGE:						
YEARS:		MONTHS:		Days:		PEL MONT	THE XISH AS	A
GENDER:						5d7=+		V
EPITAPH OR SCRIPT:	Γ	D. G.						Mark Control
						Map / Marker ID:	QUA051	
						Individual Plot ID:	QUA051	
						GPS (wgs84-18N)	lat: N44° 3' 0.326" long: W75° 46' 26.75	;3
						Cemetery:	Quaker, Slocum - Child, Rappell	
EPITAPH OR						Context:	Contiguous	
SCRIPT (CONT):					Plot Placement:	In Rows	
						Grade Slope:	Cross Slope	
						Exposure:	Open	
						Plot Accessories:	_	
						General Comments:	-	
MILITARY MARI								
Marker Plot Typ		Single						
Marker Descrip		Footstone						
Family Plot ID:								
Family Plot Nar	me:					Additional		
Associated Markers, IDs:	(QUA050		Information:				
(for this individ	ual)							
Associated Individuals, IDs	S:					References:		
(other individua	uls)							


Marker ID: QUA051

(Page 2 of 2)

PUBLIC WORKS ENVIRONMENTAL DIVISION FORT DRUM, NEW YORK



Gardner





(Page 1 of 2)

屋鱼鱼	UBLIC WORKS, ENVIRON FORT DRUM, NE			
FIRST NAME:	Smith			CONTINUES
MIDDLE NAME: F	E			
LAST NAME:	Gardner		34	so Jon of Nov (1)
MAIDEN NAME:			, (L)	Ph d Mary
BIRTH DAT	DEAT	H DATE:		CARDNER
DAY:	Day: 5			
MONTH:	MONTH: M	lay		et may 5. 1865.
YEAR:	YEAR: 18	365		Est years a mas
	AGE:		(13.)	
YEARS: 22	MONTHS: 9	DAYS: 18		
GENDER:	M			
EPITAPH OR SCRIPT:	SMITH E. / Son of / J Ann / GARDNER / d / AE. 22 years, 9 mo's	lied May 5, 1865,		
			Map / Marker ID:	QUA052
			Individual Plot ID:	QUA052
			GPS (wgs84-18N)	lat: N44° 3' 0.397" long: W75° 46' 26.794
			Cemetery:	Quaker, Slocum - Child, Rappell
Epitaph or			Context:	Contiguous
SCRIPT (CONT):			Plot Placement:	In Rows
			Grade Slope:	Cross Slope
			Exposure:	Open
			Plot Accessories:	-
			General Comments:	Marker seems to be partially buried, with part
Military Marker	Co. C. 10th NY HA			of the inscription possibly also buried. Genweb.com indicated Smith Garder as a Veteran. Confirmed by the NY state Civil War database and 10th NY HA roster.New Veteran Marker placed on 7 May 2012.
Marker Plot Type:	Single			
Marker Description	Headstone			
Family Plot ID:	-			
Family Plot Name:			Additional	GARDNER, SMITH E.—Age, 19 yrs. Enl,
Associated Markers, IDs: (for this individual)	QUA053		Information:	Aug 11, 1862, at LeRay; mustered in as Pvt, Co. G, 2nd Bat, Black River Artillery (later Co. C, 10th Art), Sept 11, 1862, to serve 3 years; discharged for disability, Nov 9, 1864, Lincoln Hospital, Washington, D. C.
Associated Individuals, IDs: (other individuals)			References:	Military Roster (http://dmna.ny.gov/historic/reghist/reghistindex. htm)

Marker ID: QUA052

(Page 2 of 2)

PUBLIC WORKS
ENVIRONMENTAL DIVISION
FORT DRUM, NEW YORK





Gardner





(PAGE 1 OF 2)

		ENVIRON DRUM, NE	MENTAL DIVISIO W YORK				
FIRST NAME:				20			
MIDDLE NAME:							
LAST NAME:	Gardner						
MAIDEN NAME:							
BIRTH DA	ITE:	DEATI	H DATE:				
Day:	Γ	DAY:		10.0			
MONTH:	Mo	:HTMC					
YEAR:	Y	EAR:			ETT A SAME		
	AGE:				CARLES TAY OF THE PARTY OF THE		
YEARS:	Months:		Days:				
GENDER:							
EPITAPH OR SCRIPT:	S. E. G.						
				Map / Marker ID:	QUA053		
				Individual Plot ID:	QUA053		
				GPS (wgs84-18N)	lat: N44° 3' 0.360" long: W75° 46' 26.722		
				Cemetery:	Quaker, Slocum - Child, Rappell		
EPITAPH OR				Context:	Contiguous		
SCRIPT (CONT):				Plot Placement:	In Rows		
				Grade Slope:	Cross Slope		
				Exposure:	Open		
				Plot Accessories:	-		
Military Marke	R -			General Comments:	-		
Marker Plot Type	: Single						
Marker Description	on Footstone						
Family Plot ID:	-						
Family Plot Name	×			Additional			
Associated Markers, IDs:	QUA052			Information:			
for this individua	1)						
Associated ndividuals, IDs:				References:			
other individuals)						

Marker ID: QUA053

(Page 2 of 2)

PUBLIC WORKS
ENVIRONMENTAL DIVISION
FORT DRUM, NEW YORK



Gardner



(PAGE 1 OF 2)

FIRST NAME:	(Unkı	nown)			
MIDDLE NAME:					
LAST NAME:	(Unk	nown)			
MAIDEN NAME:				The second second	
BIRTH D	PATE:	DE	TATH DATE:	AVE	
DAY:		Day:			
MONTH:		MONTH:			
YEAR:		YEAR:			
YEARS:	Mo	AGE: ONTHS:	Days:		
GENDER:					
EPITAPH OR SCRIPT:	(illeg	gible / none)		600 TO	
				Map / Marker ID:	QUA054
				Individual Plot ID:	QUA054
				GPS (wgs84-18N)	lat: N44° 3' 0.174" long: W75° 46' 27.178
				Cemetery:	Quaker, Slocum - Child, Rappell
EPITAPH OR				Context:	Isolated
SCRIPT (CONT)				Plot Placement:	Random
				Grade Slope:	Negative
				Exposure:	Open
				Plot Accessories:	-
				General Comments:	Located 470cm W of QUA045 and 380cm S of QUA057.
MILITARY MARK					Correcti
Marker Plot Typ		known)			
Marker Descript	ion (Unl	known)			
Family Plot ID:	-				
Family Plot Nam	ne:			Additional Information:	
Associated Markers, IDs:	-			information.	
(for this individu	al)				
Associated Individuals, IDs:				References:	
(other individual	s)				

Marker ID: QUA054 CEMETERY INTERES

(PAGE 2 OF 2)

AGE Z OF Z)

PUBLIC WORKS
ENVIRONMENTAL DIVISION
FORT DRIM NEW YORK









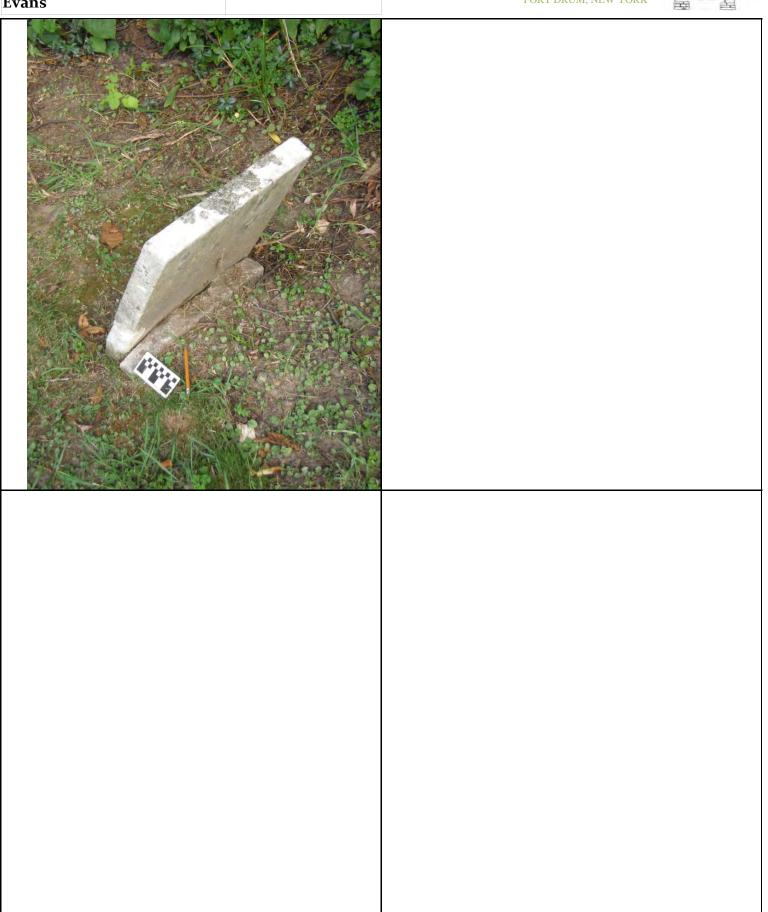
(Page 1 of 2)


园 园	FORT DRUM,	, NEW YORK		
FIRST NAME:	Sarah			
MIDDLE NAME:	A			
LAST NAME:	Evans			
MAIDEN NAME:			The same	E. SERFERE VIEW
BIRTH DA	TE: DE	ATH DATE:		
DAY:	DAY:	11		
MONTH:	MONTH:	April	2 N 2	A PROPOSE VALUE (
YEAR:	YEAR:	1843		10 Hz D
	AGE:			A THE LET THE PARTY OF THE PART
YEARS: 46	MONTHS:	DAYS:		POTOCO AND ADDRESS OF THE POTOCO A
GENDER:	F			
EPITAPH OR SCRIPT:		of / AMOS EVANS 1843, / AE. 46 yrs.		
			Map / Marker ID:	QUA055
			Individual Plot ID:	QUA055
			GPS (wgs84-18N)	lat: N44° 3' 0.594" long: W75° 46' 26.913
			Cemetery:	Quaker, Slocum - Child, Rappell
Epitaph or			Context:	Isolated
SCRIPT (CONT):			Plot Placement:	Random
			Grade Slope:	None
			Exposure:	Tree overhang and Encroaching Vegetation
			Plot Accessories:	-
			General Comments:	-
MILITARY MARKE				
Marker Plot Type:				
Marker Descriptio	n Headstone			
Family Plot ID:	-			
Family Plot Name			Additional Information:	
Associated Markers, IDs:	QUA056		information.	
for this individua				
Associated Individuals, IDs:	QUA062		References:	
(other individuals)				

Marker ID: QUA055

(PAGE 2 OF 2)

	(17102)	201 27	CULTURAL RESOUR
Sarah	A	PUBLIC WORKS ENVIRONMENTAL DIVISIO	SECTION
Evans		FORT DRUM, NEW YORK	- C





CEMETERY INTEREST

园 星		FORT DRUM,	NEW YORK		
FIRST NAME:					La Contraction of the Contractio
MIDDLE NAM	E:				
LAST NAME:	Evans				
Maiden Nam	E:				
BIRTH	DATE:	DEA	ATH DATE:		
DAY:		DAY:			
MONTH:		MONTH:			The second was a second
YEAR:		YEAR:			
	,	AGE:			TO THE SECOND SECOND
YEARS:	MC	ONTHS:	Days:		
GENDER:					
EPITAPH OR SCRIPT:	S. A.	Е.			
				Map / Marker ID:	QUA056
				Individual Plot ID:	QUA056
				GPS (wgs84-18N)	lat: N44° 3' 0.569" long: W75° 46' 26.861
				Cemetery:	Quaker, Slocum - Child, Rappell
EPITAPH OR				Context:	Isolated
SCRIPT (CONT	т):			Plot Placement:	Random
				Grade Slope:	None
				Exposure:	Tree overhang and Encroaching Vegetation
				Plot Accessories:	-
				General Comments:	-
MILITARY MAR					
Marker Plot Ty					
Marker Descrip		stone			
Family Plot ID):				
Family Plot Na	ame:			Additional	
Associated Markers, IDs:	QUA	A055		Information:	
for this individ	dual)				
Associated ndividuals, ID	os:			References:	
other individu	als)				

Marker ID: QUA056 (PAGE 2 OF 2)

PUBLIC WORKS ENVIRONMENTAL DIVISION FORT DRUM, NEW YORK



Fyans



CULTURAL RESOURCES SECTION

CEMETERY INTEREST FORM

(Page 1 of 2)

喜四和	HIH	PUBLIC		KS, ENVIR RT DRUM,		ENTAL DIVISION YORK		THE RESERVE OF THE PARTY OF THE
FIRST NAM	E:	Caleb					743 V	经 国际的 1000 1000 1000 1000 1000 1000 1000 10
MIDDLE NA	ME:							es stos
LAST NAME	NAME: Slocum							BOSM A
MAIDEN NA	AME:							AUG. 30 1833
BIRT	BIRTH DATE: DEATH DATE:							PIED
DAY:	30			DAY:	17			WA 1.887
MONTH:	Augu	st		Month:	May	7		A COOK TOWN
YEAR:	1833			YEAR:		7		表示
			AGE.	•			A San	
YEARS:	63	Mo	ONTH	S:	I	DAYS:		
GENDER:		M					T.	
EPITAPH OF SCRIPT:	?	1833	3, / DI	ED / MA		RN / AUG. 30, , 1897, / 35		
		N.Y.	. VOL	•			Map / Marker ID:	QUA057
							Individual Plot ID:	QUA057
							GPS (wgs84-18N)	lat: N44° 3' 0.294" long: W75° 46' 27.244
							Cemetery:	Quaker, Slocum - Child, Rappell
EPITAPH OF	?						Context:	Contiguous
SCRIPT (CC							Plot Placement:	In Rows
							Grade Slope:	Positive
							Exposure:	Open
							Plot Accessories:	Flags
							General Comments:	New Veteran Marker placed on 7 May 2012.
MILITARY M	ARKE	8 35 N	V.Y. V	OL.				
Marker Plot	Type:	Sing	gle					
Marker Desc	criptio	n Hea	dstone	9				
Family Plot	ID:	-						
Family Plot	Name	:					Additional	Enlisted, May 9, 1861, at Le
Associated Markers, IDs	s:	-					1	Roy; mustered in as PVT, Co. A, June 11, 1861; promoted sergeant, date not stated; commissioned as
(for this indi	vidua	1)						2nd Lieut, Co. F, Dec 27, 1862 vice J. Budlong; Commisioned 1st Lieut. Co. G. May 9. 1863: vice E. Jay Marsh.
Associated Individuals,	IDs:						References:	Military Roster (http://dmna.ny.gov/historic/reghist/reghistindex. htm)
(other indivi	duals)							

	in the state of th
Marker ID:	QUA057

(PAGE 2 OF 2)

	ENT .
CU	LTURAL RESOURCES
	SECTION
ION	量2000名号
RK	

Caleb	






(Page 1 of 2)

層		PUBLIC			NEW YORK	SION			
FIRST NAM	IE:	Pheb	e						
MIDDLE NA	AME:							A NAME OF THE PARTY OF THE PART	
LAST NAME	E:	Slocu	m					100 TAN	
MAIDEN NA	AME:							Kre way is used	
BIRT	TH DA	TE:		DE	АТН DATE:				
DAY:				DAY:	15				
MONTH:			1	Month:	May		3 2	May &	A TONE
YEAR:				YEAR:	1895				
			AGE:						
YEARS:	82	Mo	SHTNC	5:	Days:				
GENDER:		F						MARKET KANDELLE	
EPITAPH OR SCRIPT:	?	SLO	CUM	/ DIED /	/ SAMUAL G. / MAY 15, 1895, ,	/			
		AE.	82 YRS	5.			Map / Marker ID:	QUA058	
							Individual Plot ID:	QUA058	
							GPS (wgs84-18N)	lat: N44° 3' 0.339" long: W7	75° 46' 27.222
							Cemetery:	Quaker, Slocum - Child, Rap	pell
Epitaph of	?						Context:	Contiguous	
SCRIPT (CC							Plot Placement:	In Rows	
							Grade Slope:	Positive	
							Exposure:	Open	
							Plot Accessories:	-	
							General Comments:	Granite-Gray Foundation	
Military M									
Marker Plot									
Marker Desc		n Head	dstone						
Family Plot		_							
Family Plot	Name	»:					Additional Information:		
Associated Markers, IDs:		miormation.							
(for this indi	vidua	1)							
Associated Individuals,	IDs:	QUA	A059				References:		
(other indivi	duals)							

Marker ID:	QUA058

Marker ID: QUA058	(Page 2 of 2)	CULTURAL RESOURCE
Phebe		LIC WORKS MENTAL DIVISION
Slocum		RUM, NEW YORK





(Page 1 of 2)

量公司	PUBLIC WORKS, F FORT D		ONMENTAL . NEW YORK	DIVISION				
FIRST NAME:	Samuel							List Use
MIDDLE NAME:	G					PROBLEM		FOR A
LAST NAME:	Slocum					54 7 06 2		1.4
MAIDEN NAME:						E C 2		
BIRTH DA	TE:	DEA	ATH DATE:					
DAY:	D	AY:	25					
MONTH:	Мо	NTH:	May				Tight !	
YEAR:	YE	EAR:	1874					E 24.10
	AGE:							
YEARS:	MONTHS:		Days:					
GENDER:						SYS.	200	
EPITAPH OR SCRIPT:	SAMUEL G. S Month 25th. I							
					Map / Marker ID:	QUA059		
					Individual Plot ID:	QUA059		
					GPS (wgs84-18N)	lat: N44° 3' 0.380"	long: W75° 4	6' 27.194
					Cemetery:	Quaker, Slocum - C	Child, Rappell	
EPITAPH OR					Context:	Contiguous		
SCRIPT (CONT):					Plot Placement:	In Rows		
					Grade Slope:	Positive		
					Exposure:	Open		
					Plot Accessories:	_		
					General Comments:	-		
MILITARY MARKE								
Marker Plot Type:								
Marker Descriptio	n Headstone							
Family Plot ID:	-							
Family Plot Name					Additional Information:			
Associated Markers, IDs:	QUA060				information.			
for this individua	1)							
Associated ndividuals, IDs:	QUA058				References:			
other individuals)								

Marker ID: QUA059

(Page 2 of 2)

CULTURAL RESOURCES

Samuel G		ENV	PUBLIC WORKS	SECTION	
Slocum		FC	VIRONMENTAL DIVISION ORT DRUM, NEW YORK	屋山屋	



(PAGE 1 OF 2)

FIRST NAME:				
MIDDLE NAME:				
LAST NAME: Slocum				
MAIDEN NAME:		含多多种的		
BIRTH DAT		家多分量	第三次	
DAY:	DAY:		方式 多数格然	
MONTH:	MONTH:	美国工作的 态		
YEAR:	YEAR:	VANA SE		
YEARS:	AGE: MONTHS: Days:			
GENDER:				
EPITAPH OR SCRIPT:	S. G. S.	MYNA.		
		Map / Marker ID:	QUA060	
		Individual Plot ID:	QUA060	
		GPS (wgs84-18N)	lat: N44° 3' 0.353" long: W75° 46' 27.120	
		Cemetery:	Quaker, Slocum - Child, Rappell	
EPITAPH OR		Context:	Contiguous	
SCRIPT (CONT):		Plot Placement:	In Rows	
		Grade Slope:	Positive	
		Exposure:	Open	
		Plot Accessories:	-	
		General Comments:	-	
MILITARY MARKER				
Marker Plot Type:	Single			
Marker Description	Footstone			
Family Plot ID:	-			
Family Plot Name:		Additional Information:		
Associated Markers, IDs:	QUA059	information.		
(for this individual)				
Associated Individuals, IDs: (other individuals)		References:		

Marker ID: QUA060

(Page 2 of 2)

CU	LTURAL RESOURCES
	SECTION
ISION	量20次至
ORK	E

C1	





(PAGE 1 OF 2)

FIRST NAME:	(Unknown)			
MIDDLE NAME:		the said of		
LAST NAME:	NAME: (Unknown)		THE TAXABLE PROPERTY.	
MAIDEN NAME:				
BIRTH DA	TE: DEATH DATE:			
DAY:	DAY:	《沙· / / / /	计算数据 1000000000000000000000000000000000000	
MONTH:	MONTH:	学性 (例		
YEAR:	YEAR:		A A TOP S	
27	AGE:			
YEARS:	MONTHS: Days:		A PANANCE	
GENDER:				
EPITAPH OR SCRIPT:	(none)			
		Map / Marker ID:	QUA061	
		Individual Plot ID:		
		GPS (wgs84-18N)	lat: N44° 3' 0.434" long: W75° 46' 27.046	
		Cemetery:	Quaker, Slocum - Child, Rappell	
EPITAPH OR		Context:	Contiguous	
SCRIPT (CONT):		Plot Placement:	In Rows	
		Grade Slope:	Positive	
		Exposure:	Open	
		Plot Accessories:	-	
		General Comments:	Likely Footstone Based on Relationship to other Footstones. Located 41 cm SW of	
MILITARY MARKE			QUA0063.	
Marker Plot Type:				
Marker Description	n Footstone			
Family Plot ID:	-			
Family Plot Name		Additional Information:		
Associated Markers, IDs:		information.		
(for this individua				
Associated Individuals, IDs:		References:		

Marker ID:	QUA061

(PAGE 2 OF 2)

Marker ID: QUA061	(Page 2 of 2)	cu	LTURAL RESOURCES
(Unknown)		PUBLIC WORKS	SECTION
(Unknown)		ENVIRONMENTAL DIVISION FORT DRUM, NEW YORK	層可和層
(Chanowii)			
	7 1 1 1 1 1 1 1 1 1 1 1 1 1 1 1 1 1 1 1		
外域区数位系引领	A MATTER		
三 个公众权			
X 的 的 不 G W G			



(Page 1 of 2)

	P	PUBLIC WORKS, ENVIRONMENTAL DIVISIO FORT DRUM, NEW YORK			1					-							
FIRST NAM	E:	Sarah							(N								
MIDDLE NA	ME:]	M								13	64	. sh		No.	1		
Last Name	Ξ:]	Evans	3							料	. E .						67
Maiden Name:								1									
BIRT	TH DAT	TE:	: DEATH DATE:														
Day:			Γ	DAY:	11							101	D	u			
MONTH:			Mo	:НТИС	Dece	ember					10	CIT		102			
YEAR:			Y	EAR:	1862					Δ			SIMI				
			AGE:								Y I		1				Na.
YEARS:	31	Mo	ONTHS:	3		AYS:	2					lay la",					
GENDER:		F													4	H	\$ -
Epitaph or Script:	?	Ann	/ EVAN	NS / D			& Sarah 1. 1862.										
		/ AE	/ AE. 21 y. 3m. 2d.					Map / N	Iarker ID:	QU	QUA062						
								Individu	ual Plot ID:	QU	QUA062						
								GPS (w	gs84-18N)	lat:	N44° 3	' 0.481"	lon	g: W75	5° 46'	27.1	.25
								Cemeter	y:	Qua	aker, Slo	ocum -	Child,	Rappe	ell		
Epitaph or	2							Context:		Contiguous							
SCRIPT (CO								Plot Placement: In Rows									
								Grade S	Grade Slope: None								
								Exposure: Open Plot Accessories: -									
								General	Comments:	-							
Military M.																	
Marker Plot			Single														
Marker Desc	cription	Head	Headstone														
Family Plot	ID:	_															
Family Plot	Name:							Addition									
Associated Markers, IDs	s:	QUA	A063					Informa	tion:								
for this indi	vidual)															
Associated Individuals, Individuals, Individuals, Individuals		QUA	A055					Reference	ces:								
)																

Marker ID: QUA062

(Page 2 of 2)

CULTURAL RESOURCES



(PAGE 1 OF 2)

FIRST NAME.							
MIDDLE NAME:			THE WAR				
LAST NAME:	Evans		No. of the second				
MAIDEN NAME:							
BIRTH DA	ATE:	PEATH DATE:	3334				
Day:	DAY:		医				
MONTH:	Month	H:	A VILLO				
YEAR:	YEAR:			第二日 			
	AGE:						
YEARS:	MONTHS:	Days:		图			
GENDER:				K STALL STORY			
EPITAPH OR SCRIPT:	S. M. E.						
Servir 1.							
			Individual Plot ID:	~			
			GPS (wgs84-18N)				
			Cemetery:	Quaker, Slocum - Child, Rappell			
EPITAPH OR			Context:	Contiguous			
SCRIPT (CONT):			Plot Placement:	In Rows			
			Grade Slope:	None			
			Exposure:	Open			
			Plot Accessories:	-			
			General Comments:	-			
MILITARY MARKE	ER -						
Marker Plot Type	: Single						
Marker Description	on Footstone						
Family Plot ID:	-						
Family Plot Name	e:		Additional				
Associated Markers, IDs:	QUA062		Information:				
(for this individua	al)						
Associated Individuals, IDs:			References:				
(other individuals)						

Marker ID: QUA063

(Page 2 of 2)

CU	LTURAL RESOURCES
	SECTION
ISION	量和少多
)RK	是一个一

Evans





(Page 1 of 2)

PUBLIC WORKS, ENVIRONMENTAL DIVISION

是		FORT	DRUM, N	NEW YORK	77 757017				-	1
FIRST NAME	E: E :	unice								
Middle Nai	ME:							AND OF		
LAST NAME	: G	ardner						A		175
MAIDEN NAI	ME:									
BIRTI	н Date	Ξ.:	DEA	TH DATE:		100		To the same		/ * *
DAY:			DAY:							
MONTH:		M	IONTH:					3/comes	Land	
YEAR:			YEAR:					laday	S	
		AGE:								
YEARS:	58	MONTHS:	1	DAYS:	15					- An - I
GENDER:		F							100	
EPITAPH OR SCRIPT:		EUNICE, / GARDNER	/ Died /	(illegible	e)					
		18(??) / AE. 58 years, 1mo, & 15 days				Map / Marker ID:	QUA064			
						Individual Plot ID:	QUA064			
						GPS (wgs84-18N)	lat: N44° 3' 0.5	512" long	:W75° 46	5' 27.108
						Cemetery:	Quaker, Slocus	m - Child,	Rappell	
EPITAPH OR						Context:	Contiguous			
SCRIPT (CO	NT):					Plot Placement:	In Rows			
						Grade Slope:	None			
						Exposure:	Open			
						Plot Accessories:	_			
						General Comments:	_			
MILITARY MA										
Marker Plot T		Single								
Marker Desci	_	Headstone								
Family Plot I		-								
Family Plot N	Vame:					Additional Information:				
Associated Markers, IDs	:	QUA065				information.				
for this indiv	vidual)									
Associated Individuals, I	Ds:					References:				
other individ	luals)									

Marker ID:	QUA064

(Page 2 of 2)

	CULTURAL RESOURCES
PUBLIC WORKS ENVIRONMENTAL DIVISIO FORT DRUM, NEW YORK	and 60 . Vist 11 -

unice	PUBLIC WORKS ENVIRONMENTAL DIVISION FORT DRUM, NEW YORK
Gardner	FORT DRUM, NEW YORK
一种,这种人们的一种人们的一种人们的一种人们的一种人们的一种人们的一种人们的一种人们的一	
了 方:"他是一个一个一个	



(PAGE 1 OF 2)

FIRST NAME.									
MIDDLE NAME	::					的方法	10-4-26	VEST TO	
LAST NAME:	Gai	rdner							
MAIDEN NAME	Ξ:						S F		
BIRTH L	DATE:		DEA	ATH DATE:					
DAY:			Day:					一方列。	
MONTH:		N	MONTH:					公司在60 66	
YEAR:			YEAR:					The View of	
		AGE:					F370 4	1、大文介心为代	
YEARS:		Months	:	Days:					
GENDER:						发展的			
EPITAPH OR SCRIPT:	Е	. G.					会型		
						Map / Marker ID:	QUA065		
						Individual Plot ID:	QUA065		
						GPS (wgs84-18N)	lat: N44° 3' 0.477"	long: W75° 46' 27.020	
						Cemetery:	Quaker, Slocum - Child, Rappell		
EPITAPH OR						Context:	Contiguous		
SCRIPT (CONT)):					Plot Placement:	In Rows		
						Grade Slope:	None		
						Exposure:	Open		
						Plot Accessories:	-		
						General Comments:	-		
MILITARY MARI									
Marker Plot Typ		ingle							
Marker Descrip		ootstone							
Family Plot ID:									
Family Plot Nar	me:					Additional Information:			
Associated Markers, IDs:		QUA064				information:			
(for this individ	ual)								
Associated Individuals, IDs	3:					References:			
(other individua	als)								

Marker ID: QUA065

(PAGE 2 OF 2)

(CULTURAL RESOURCES
PUBLIC WORKS RONMENTAL DIVISION T DRUM, NEW YORK	SECTION

Cardner		

Gardner		ENVIRONMENTAL DIVISION FORT DRUM, NEW YORK	量如置



(PAGE 1 OF 2)

FIRST NAME:	(Unknown)			
MIDDLE NAME:				
LAST NAME:	(Unknown)			表示。这样是一个Mixxxx
MAIDEN NAME:			() ()	《广泛》《《 《《《》
BIRTH DA	ATE:	EATH DATE:		
DAY:	DAY:		这个人们	
MONTH:	MONTH	I:	美女人 大学	
YEAR:	YEAR:			
	AGE:	AGE:		
YEARS:	MONTHS:	DAYS:		
GENDER:			学了位为	
EPITAPH OR SCRIPT:	(none)		《 表表示》	
			Map / Marker ID:	QUA066
			Individual Plot ID:	QUA066
			GPS (wgs84-18N)	lat: N44° 3' 0.539" long: W75° 46' 27.087
			Cemetery:	Quaker, Slocum - Child, Rappell
EPITAPH OR			Context:	Contiguous
SCRIPT (CONT):			Plot Placement:	In Rows
			Grade Slope:	None
			Exposure:	Open
			Plot Accessories:	_
			General Comments:	Located 116cm NE of QUA 046 & 190cm NW of QUA067. Likely Headstone due to
MILITARY MARKE				relationship to other stones.
Marker Plot Type				
Marker Description	on Headstone			
Family Plot ID:	Plot ID:			
Family Plot Name			Additional Information:	
Associated Markers, IDs:	QUA067		Information:	
(for this individua	al)			
Associated Individuals, IDs:			References:	
(other individuals)			


Marker ID: QUA066 CEMETERY IN (PAGE

(Unknown)

(Page 2 of 2)

_
PUBLIC WORKS
ENVIRONMENTAL DIVISION
FORT DRUM, NEW YORK







(PAGE 1 OF 2)

FIRST NAME:						
MIDDLE NAME:			(2)			
LAST NAME:	(Unknown)			Z POLICE CONTRACTOR OF THE PROPERTY OF THE PRO		
MAIDEN NAME:				小一		
BIRTH DA	TE: DE	EATH DATE:				
DAY:	Day:		为美元			
MONTH:	Month		松水产力			
YEAR:	YEAR:					
	AGE:		A SKALL			
YEARS:	MONTHS:	Days:				
GENDER:						
EPITAPH OR SCRIPT:	(none)					
			Map / Marker ID:	QUA067		
			Individual Plot ID:	QUA067		
			GPS (wgs84-18N)	lat: N44° 3' 0.516" long: W75° 46' 26.995		
			Cemetery:	Quaker, Slocum - Child, Rappell		
EPITAPH OR			Context:	Contiguous		
SCRIPT (CONT):			Plot Placement:	In Rows		
			Grade Slope:	None		
			Exposure:	Open		
			Plot Accessories:	-		
			General Comments:	Likely Footstone due to relation to other stones.		
MILITARY MARKEI	₹ _					
Marker Plot Type: (Unknown)						
Marker Description	Footstone					
Family Plot ID:	-					
Family Plot Name	:		Additional			
Associated Markers, IDs:	QUA066		Information:			
(for this individual)					
Associated Individuals, IDs:			References:			
(other individuals)						

Marker ID: QUA067

(PAGE 2 OF 2)

PUBLIC WORKS IVIRONMENTAL DIVISIO FORT DRUM, NEW YORK	and 60 1 1 4 1 -1

	PUBLIC WORKS SECTION
(Unknown)	ENVIRONMENTAL DIVISION FORT DRUM, NEW YORK



(PAGE 1 OF 2)

FIRST NAM	E:	Caleb)			
MIDDLE NA	ME:					
LAST NAME: Palmer						
MAIDEN NA	AME:					The Management of the Control of the
BIRT	TH DAT	TE:	\mathcal{L}	EATH DATE:	THE WAY	
Day:			DAY:	6		
MONTH:			Month	January		Lay -
YEAR:			YEAR:	1867		
YEARS:	87		AGE: ONTHS: 11	DAYS:		
GENDER:		M				
EPITAPH OR SCRIPT:		mo.	1867 / AE. 87	/ died / 6th day, 1st ' yrs. & 11 mos. /	No.	
				5 WIFE / died / 3d. / AE. 75 yrs. 1 mo. &	Map / Marker ID:	QUA068
		17 ds			Individual Plot ID:	QUA068a
					GPS (wgs84-18N)	lat: N44° 3' 0.426" long: W75° 46' 27.427
					Cemetery:	Quaker, Slocum - Child, Rappell
EPITAPH OR					Context:	Contiguous
SCRIPT (CO	NT):				Plot Placement:	In Rows
					Grade Slope:	Cross Slope
					Exposure:	Open
					Plot Accessories:	-
					General Comments:	-
MILITARY MA						
Marker Plot		Dou				
Marker Desc		n Head	dstone			
Family Plot I		-				
Family Plot I	Name:				Additional Information:	
Associated Markers, IDs:		QUA	A069, QUA01	70	mormación.	
(for this indiv	vidual)				
Associated Individuals, 1	IDs:	QUA	A070b		References:	
(other individual)	duals)					


Marker ID: QUA068

(Page 2 of 2)

PUBLIC WORKS
ENVIRONMENTAL DIVISION
FORT DRUM, NEW YORK



(Caleb	





(PAGE 1 OF 2)

FIRST NAME	:]	Patie	nce					
MIDDLE NAM	ИЕ:							
LAST NAME: Palmer								
MAIDEN NAM	ME:						A CALL	No.
BIRTH	H DAT	TE:		DE	ATH DATE:			
DAY:				Day:	3	Co. Sale Consult	行及是自分	
MONTH:			ľ	MONTH:	April	TO JOHN		
YEAR:				YEAR:	1861			
			AGE:					
YEARS: 7	75	Mo	ONTHS	5: 1	Days: 17		Marien History	1
GENDER:		F						L STALL TO
EPITAPH OR SCRIPT:					died / 6th day, 1st	A Comment		为 _被 学业分
SCRIPT.			mo. 1867 / AE. 87 yrs. & 11 mos. / PATIENCE, / HIS WIFE / died / 3d.					
		Day	4th mo		AE. 75 yrs. 1 mo. &	Map / Marker ID:	QUA068	
		17 d	s.			Individual Plot ID:	QUA068b	
						GPS (wgs84-18N)	lat: N44° 3' 0.426"	long: W75° 46' 27.427
						Cemetery:	Quaker, Slocum - C	hild, Rappell
Epitaph or						Context:	Contiguous	
SCRIPT (CON	1T):					Plot Placement:	In Rows	
						Grade Slope:	Cross Slope	
						Exposure:	Open	
						Plot Accessories:	-	
						General Comments:	-	
MILITARY MAI								
Marker Plot T	Type:	Dou	Double					
Marker Descri	iptior	Headstone						
Family Plot II	D:	-	-					
Family Plot N	lame:					Additional		
Associated Markers, IDs:		QUA	QUA069, QUA070		Information:			
(for this indivi	idual)						
Associated Individuals, II		QUA	A 070a			References:		
(other individu	uals)							

Marker ID: QUA068

Patience

(Page 2 of 2)

PUBLIC WORKS
ENVIRONMENTAL DIVISION
FORT DRUM, NEW YORK



Palmer		FORT DRUM, NEW YORK	屋



(Page 1 of 2)

E P	PUBLIC WORKS, ENVIRONMENTAL DIVISION FORT DRUM, NEW YORK						
FIRST NAME:			经验的基础的				
MIDDLE NAME:			"是我们是一个人				
LAST NAME:	Palmer		大型企业 了全国企业企业				
MAIDEN NAME:			A TOTAL AND THE STATE OF THE ST				
BIRTH DAT	TE: DEATH DATE:		A * \ \ (* 大學)				
DAY:	DAY:		Carry Carry And Annual Control				
MONTH:	MONTH:						
YEAR:	YEAR:						
	AGE:						
YEARS:	MONTHS: DAYS:						
GENDER:			经 人的				
EPITAPH OR SCRIPT:	P. P.						
		Map / Marker ID:	QUA069				
		Individual Plot ID:	QUA069				
		GPS (wgs84-18N)	lat: N44° 3' 0.374" long: W75° 46' 27.368				
		Cemetery:	Quaker, Slocum - Child, Rappell				
EPITAPH OR		Context:	Contiguous				
SCRIPT (CONT):		Plot Placement:	In Rows				
		Grade Slope:	Cross Slope				
		Exposure:	Open				
		Plot Accessories:	-				
		General Comments:	-				
MILITARY MARKER							
Marker Plot Type:	Single						
Marker Description	Footstone						
Family Plot ID:	-						
Family Plot Name:		Additional					
Associated Markers, IDs:	QUA068	Information:					
for this individual)							
Associated ndividuals, IDs:		References:					
other individuals)							

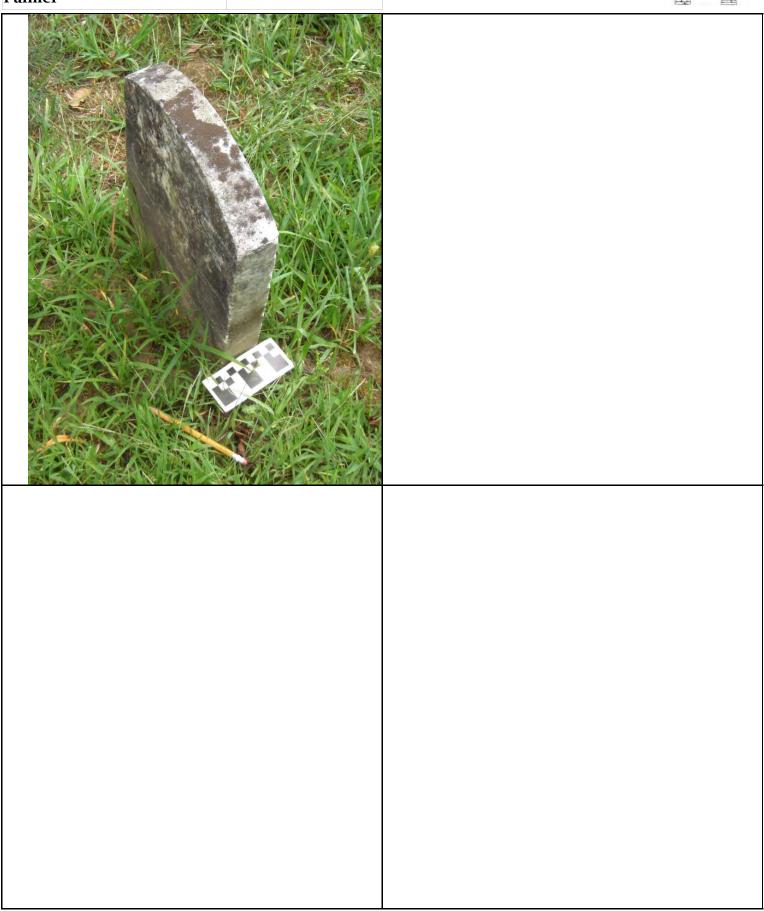
Marker ID: QUA069

(Page 2 of 2)

PUBLIC WORKS
ENVIRONMENTAL DIVISION
FORT DRUM, NEW YORK



Palmer





(PAGE 1 OF 2)

FIRST NAME:					ALC: MARKET MARKET AND THE PARTY OF THE PART
MIDDLE NAME:				JAN VAN	
LAST NAME:	Palmer	!			
MAIDEN NAME:				Service Services	医部位于 (1)
BIRTH D	ATE:	DEA	ATH DATE:	THE STATE OF THE S	
DAY:		DAY:			
MONTH:		MONTH:			
YEAR:		YEAR:			
YEARS:		NTHS:	Days:		
GENDER:				S. Charles	HALL KAN
EPITAPH OR SCRIPT:	C. P.			Y STATE	
				Map / Marker ID:	QUA070
				Individual Plot ID:	QUA070
				GPS (wgs84-18N)	lat: N44° 3' 0.409" long: W75° 46' 27.346
				Cemetery:	Quaker, Slocum - Child, Rappell
EPITAPH OR				Context:	Contiguous
SCRIPT (CONT):				Plot Placement:	In Rows
				Grade Slope:	Cross Slope
				Exposure:	Open
				Plot Accessories:	-
				General Comments:	-
MILITARY MARKI					
Marker Plot Type					
Marker Descripti	on Footst	one			
Family Plot ID:	-				
Family Plot Nam				Additional Information:	
Associated Markers, IDs:	QUA0)68		information.	
(for this individua	al)				
Associated Individuals, IDs:				References:	
(other individuals	s)				

Marker ID: QUA070

(Page 2 of 2)

CU	LTURAL R
BLIC WORKS	SECTI
MENTAL DIVISION	昌5个
RUM, NEW YORK	E

CU	LTURAL RESOURCES
	SECTION
SION	冒入小为星
RK	上





(PAGE 1 OF 2)

FIRST INAM	IE.	James							
MIDDLE NA	AME:	IE: M					第一个人的		The state of the s
LAST NAME: Slocum									
MAIDEN NAME:									
BIR	TH DA	TE:		DE.	ATH DATE:		A PARTY		and what the
Day:			DAY: 25						THE VALUE OF
MONTH:				Month:	October			S. G. STP Inc.	
YEAR:				YEAR:	1861			Storum	MAKS.
			AGE:					W. 25 Tr.	Market
YEARS:	24	M	ONTH	5: 6	Days:	19		P LOUIS	
GENDER:		M					NAME OF THE PARTY	LAX V	VIII NASE
EPITAPH OF SCRIPT:	?	SLO	CUM	, DIED /	OF / S.G. & ′ 10th M. 25		在至	WXW.	外之為
		1861	l / AE.	. 24 Ys. 6	Mo. 19d.		Map / Marker ID:	QUA071	
							Individual Plot ID:	QUA071	
			GPS (wgs84-18N)	lat: N44° 3' 0.494"	long: W75° 46' 27.369				
					Cemetery:	Quaker, Slocum - C	hild, Rappell		
Epitaph of	PITAPH OR			Context:	Contiguous				
SCRIPT (CC	ONT):						Plot Placement:	In Rows	
							Grade Slope:	Cross Slope	
							Exposure:	Open	
							Plot Accessories:	-	
							General Comments: -		
Military M	IARKEI	R -							
Marker Plot	Type:	Sing	gle						
Marker Desc	cription	n Hea	dstone						
Family Plot	ID:	-							
Family Plot	Name	:					Additional		
Associated Markers, IDs:		QUA	QUA072				Information:		
(for this indi	ividual	1)							
Associated Individuals,	IDs:	QUA	A073				References:		
(other indivi	iduals)								

Marker ID: QUA071

(Page 2 of 2)

	(1.1.02)	= 0. = /	CULTURAL RESOURCE
James	M	PUBLIC WORKS ENVIRONMENTAL DIVISION	SECTION
Slocum		FORT DRUM, NEW YORK	and 60 1 1 1 1 1 1





(Page 1 of 2)

P	UBLIC WORK		OF 2) DNMENTAL DIVISION NEW YORK	. 6	
FIRST NAME:					10 - 114 - Alexander
MIDDLE NAME:					
LAST NAME:	Slocum				
MAIDEN NAME:					公文等等等 加入
BIRTH DAT	TE:	DEA	TH DATE:	30.00	THE SECOND STATE OF THE SE
DAY:		Day:			
MONTH:	N	MONTH:			会员企业和学 农业的
YEAR:		YEAR:			
	AGE:			77	
YEARS:	MONTHS	5:	Days:	10%	
GENDER:					STATE OF THE STATE
EPITAPH OR SCRIPT:	J. M. S.			121	
				Map / Marker ID:	QUA072
				Individual Plot ID:	QUA072
				GPS (wgs84-18N)	lat: N44° 3' 0.466" long: W75° 46' 27.300
				Cemetery:	Quaker, Slocum - Child, Rappell
Epitaph or				Context:	Contiguous
SCRIPT (CONT):				Plot Placement:	In Rows
				Grade Slope:	Cross Slope
				Exposure:	Open
				Plot Accessories:	-
				General Comments:	-
MILITARY MARKER					
Marker Plot Type:	Single				
Marker Description	Footstone				
Family Plot ID:	-				
Family Plot Name:				Additional	
Associated Markers, IDs:	QUA071			Information:	
(for this individual))				
Associated Individuals, IDs:				References:	
(other individuals)					

Marker ID: QUA072

(Page 2 of 2)

PUBLIC WORKS
ENVIRONMENTAL DIVISION
FORT DRUM, NEW YORK



Slocum





(Page 1 of 2)

E DATE P	UBLIC WORKS, ENVIRONMENTAL DIVISION FORT DRUM, NEW YORK		
FIRST NAME:	Anzonetta	A Property	
MIDDLE NAME:			A SHARING MARKET
LAST NAME:	Slocum	3.11.0/%	
MAIDEN NAME:			Same was a few or the same
BIRTH DAT	E: DEATH DATE:		Control of the Control
DAY:	DAY: 9		The state of the s
MONTH:	MONTH: June		
YEAR:	YEAR: 1858		
YEARS: 8	AGE: MONTHS: DAYS:		trime.
GENDER:	F		大学的人
EPITAPH OR SCRIPT:	ANZONETTA / daughter of / S.G. & PHEBE / SLOCUM / DIED / 8 mo. 9, 1858, / AE. 8 yrs.		THE WAY
	1000, / AE. 8 yrs.	Map / Marker ID:	QUA073
		Individual Plot ID:	QUA073
		GPS (wgs84-18N)	lat: N44° 3' 0.526" long: W75° 46' 27.343
		Cemetery:	Quaker, Slocum - Child, Rappell
Epitaph or		Context:	Contiguous
SCRIPT (CONT):		Plot Placement:	In Rows
		Grade Slope:	Cross Slope
		Exposure:	Open
		Plot Accessories:	-
		General Comments:	-
MILITARY MARKER			
Marker Plot Type:	Single		
Marker Description	Headstone		
Family Plot ID:	-		
Family Plot Name:		Additional Information:	
Associated Markers, IDs:	-	mornation.	
(for this individual)			
Associated Individuals, IDs:	QUA071	References:	
(other individuals)			


Marker ID: QUA073

Anzonetta

(PAGE 2 OF 2)

PUBLIC WORKS
ENVIRONMENTAL DIVISION
DODE DOUBL MENU MODIL







(PAGE 1 OF 2)

FIRST NAME:	M				
MIDDLE NAME:				THE RESIDENCE OF THE PARTY OF T	
LAST NAME:	Slocu	m			
MAIDEN NAME:					SECTION AND SECTION
BIRTH D	ATE:	Di	EATH DATE:		
DAY:		DAY:			
MONTH:		Month	:		
YEAR:		YEAR:			Phi A Line And Andrews
		AGE:			F A CONTRACTOR
YEARS:	Mo	ONTHS:	DAYS:		
GENDER:				有实业 代表	
EPITAPH OR SCRIPT:	M. S	Slocum (top)			
				Map / Marker ID:	QUA074
				Individual Plot ID:	QUA074
				GPS (wgs84-18N)	lat: N44° 3' 0.576" long: W75° 46' 27.299
				Cemetery:	Quaker, Slocum - Child, Rappell
EPITAPH OR				Context:	Contiguous
SCRIPT (CONT):				Plot Placement:	In Rows
				Grade Slope:	Cross Slope
				Exposure:	Open
				Plot Accessories:	Flag
				General Comments:	Likely Associated with QUA075, given design, location, dimensions, condition, and material
MILITARY MARK					type.
Marker Plot Typ					
Marker Descripti	ion Head	dstone			
Family Plot ID:	-				
Family Plot Nam	ie:			Additional Information:	
Associated Markers, IDs:	-			information:	
(for this individu	al)				
Associated Individuals, IDs:	_	A075		References:	
(other individual	s)				

Marker ID: QUA074

(Page 2 of 2)

PUBLIC WORKS
ENVIRONMENTAL DIVISION
FORT DRIIM NEW YORK



IVI	
Slocum	
	在2015年

Slocum		FORT DRUM, NEW YORK	国星



(PAGE 1 OF 2)

FIRST NAME:	С		
MIDDLE NAME:			
LAST NAME:	Slocum		
MAIDEN NAME:			
BIRTH DA	TE: DEATH DATE:		
DAY:	DAY:		the Charles of the Control of the Co
MONTH:	MONTH:		
YEAR:	YEAR:		
	AGE:		
YEARS:	MONTHS: DAYS:	10000	
GENDER:			
EPITAPH OR SCRIPT:	C. Slocum (top)		
		Map / Marker ID:	QUA075
		Individual Plot ID:	QUA075
		GPS (wgs84-18N)	lat: N44° 3' 0.606" long: W75° 46' 27.278
		Cemetery:	Quaker, Slocum - Child, Rappell
EPITAPH OR		Context:	Contiguous
SCRIPT (CONT):		Plot Placement:	In Rows
		Grade Slope:	Cross Slope
		Exposure:	Open
		Plot Accessories:	-
		General Comments:	Likely Associated with QUA074, given design, location, dimensions, condition, and material
MILITARY MARKER			type.
Marker Plot Type:	Single		
Marker Description	Headstone		
Family Plot ID:	-		
Family Plot Name:		Additional	
Associated Markers, IDs:	-	Information:	
(for this individual)		
Associated Individuals, IDs:	QUA074	References:	
(other individuals)			

larker ID:	QUA075		(Page	2 of 2



C	
Slocum	
A CONTRACTOR OF THE PARTY OF TH	一个一个一个一个一个一个一个一个一个一个一个一个一个一个一个一个一个一个一个



(PAGE 1 OF 2)

FIRST NAME:	(Unknown)		
MIDDLE NAME:			6 次数,持续2个数据
LAST NAME:	(Unknown)		
MAIDEN NAME:			
BIRTH DA			
DAY:	DAY:		
MONTH:	MONTH:		The second second
YEAR:	YEAR:	44	The second second
	AGE:	USIN 27	
YEARS:	MONTHS: DAYS:	-47	
GENDER:			
EPITAPH OR SCRIPT:	(none)		
		Map / Marker ID:	QUA076
		Individual Plot ID:	QUA076
		GPS (wgs84-18N)	lat: N44° 3' 0.639" long: W75° 46' 27.244
		Cemetery:	Quaker, Slocum - Child, Rappell
EPITAPH OR		Context:	Contiguous
SCRIPT (CONT):		Plot Placement:	In Rows
		Grade Slope:	Cross Slope
		Exposure:	Tree Overhang
		Plot Accessories:	-
		General Comments:	Likely a headstone due to its relationship (in rows) with other headstones.
MILITARY MARKER	₹ -		10ws) with other headstones.
Marker Plot Type:	(Unknown)		
Marker Description	Headstone		
Family Plot ID:	-		
Family Plot Name:		Additional	
Associated Markers, IDs:	-	Information:	
(for this individual			
Associated Individuals, IDs:		References:	
(other individuals)			

	_	CEMETERT
Marker ID:	OUA076	(PA

(Page 2 of 2)

PUBLIC WORKS
ENVIRONMENTAL DIVISION
FORT DRUM, NEW YORK









(PAGE 1 OF 2)


FIRST NAME:	(Unknown)		
MIDDLE NAME:			了这个人工工 会
LAST NAME:	(Unknown)	NAME OF THE PARTY	
MAIDEN NAME:			The state of the s
BIRTH DA			
DAY:	DAY:		
MONTH:	MONTH:		
YEAR:	YEAR:		
	AGE:		
YEARS:	MONTHS: DAYS:		
GENDER:			THE RESERVE TO THE RE
EPITAPH OR SCRIPT:	(none)		
		Map / Marker ID:	QUA077
		Individual Plot ID:	QUA077
		GPS (wgs84-18N)	lat: N44° 3' 0.671" long: W75° 46' 27.220
		Cemetery:	Quaker, Slocum - Child, Rappell
EPITAPH OR		Context:	Contiguous
SCRIPT (CONT):		Plot Placement:	In Rows
		Grade Slope:	Cross Slope
		Exposure:	Tree Overhang
		Plot Accessories:	-
		General Comments:	Likely a headstone due to its relationship (in rows) with other headstones.
MILITARY MARKER	-		lows) with other headstones.
Marker Plot Type:	(Unknown)		
Marker Description	Headstone		
Family Plot ID:	-		
Family Plot Name:		Additional	
Associated Markers, IDs:	-	Information:	
(for this individual			
Associated Individuals, IDs:		References:	
(other individuals)			

Marker ID: QUA077

(Page 2 of 2)

(Unknown)		PUBLIC WORKS ENVIRONMENTAL DIVISIO
(Unknown)		FORT DRUM, NEW YORK







(Page 1 of 2)

FIRST NAME:	(Unknown)		
MIDDLE NAME:		AL SERIES	
LAST NAME:	(Unknown)		
MAIDEN NAME:			
BIRTH DA		TO AN LANGE	
DAY:	DAY:		
MONTH:	MONTH:		
YEAR:	YEAR:		
	AGE:		
YEARS:	MONTHS: DAYS:		
GENDER:		200 CO	
EPITAPH OR SCRIPT:	(none)		
		Map / Marker ID:	QUA078
		Individual Plot ID:	QUA078
		GPS (wgs84-18N)	lat: N44° 3' 0.699" long: W75° 46' 27.194
		Cemetery:	Quaker, Slocum - Child, Rappell
EPITAPH OR		Context:	Contiguous
SCRIPT (CONT):		Plot Placement:	In Rows
		Grade Slope:	Cross Slope
		Exposure:	Tree Overhang and Encroaching Vegetation
		Plot Accessories:	-
		General Comments:	Likely a headstone due to its relationship (in rows) with other headstones.
MILITARY MARKE	R -		lows) with other headstones.
Marker Plot Type:			
Marker Descriptio	n Headstone		
Family Plot ID:	-		
Family Plot Name	:	Additional	
Associated Markers, IDs:	-	Information:	
(for this individual			
Associated Individuals, IDs:		References:	
(other individuals)			

INTEREST FORM

	-	CEMETERY INTER
Marker ID:	OUA078	(PAGE 2 OF

(171022012)				

(Unknown) PUBLIC WORKS ENVIRONMENTAL DIVISION FORT DRUM, NEW YORK (Unknown)







(PAGE 1 OF 2)
PUBLIC WORKS, ENVIRONMENTAL DIVISION

屋山屋	TOD			NEW YORK			Service Transfer of
FIRST NAME:	(U	nknown	1)				可靠[STAN]
MIDDLE NAME	Ξ:				HYCHW 展		NAME OF THE PARTY
LAST NAME:	(U :	nknown	1)				
MAIDEN NAME	E:						A A VA
BIRTH I	Date:		DEA	TH DATE:		10 TO	
DAY:			DAY:		TO MAKE THE		
MONTH:		N	MONTH:				
YEAR:			YEAR:				
		AGE:					
YEARS:		MONTHS	5:	Days:		TI NAME	Day Bay / Norsa
GENDER:							
EPITAPH OR SCRIPT:		(illegible AE yrs		/ / DIED / /			
					Map / Marker ID:	QUA079	
					Individual Plot ID:	QUA079	
					GPS (wgs84-18N)	lat: N44° 3' 0.418"	long: W75° 46' 27.546
					Cemetery:	Quaker, Slocum - C	hild, Rappell
Epitaph or					Context:	Isolated	
SCRIPT (CONT	¯):				Plot Placement:	In Rows	
					Grade Slope:	Negative	
					Exposure:	Open	
					Plot Accessories:	-	
					General Comments:	Possible "son of" or "o	daughter of".
Military Mar							
Marker Plot Ty	_	Single					
Marker Descrip	otion I	Headstone					
Family Plot ID:	-						
Family Plot Na	me:				Additional		
Associated Markers, IDs:	-				Information:		
(for this individ	lual)						
Associated Individuals, IDs	s:				References:		
(other individua	als)						

Marker ID: QUA079	CEMETERY INTE (PAGE 2 O		ca	ULTURAL RESOURCES
(Unknown)		P) FNVIRO	UBLIC WORKS NMENTAL DIVISION	SECTION
(Unknown)		FORT	DRUM, NEW YORK	屋 星



(Page 1 of 2)


FIRST NAME:	Abigail			
MIDDLE NAME:				
LAST NAME:	Howland		上, 1000 (1000)	A STATE OF THE PARTY OF THE PAR
MAIDEN NAME:			Asserted Citiber	
BIRTH DA	TE: DE	ATH DATE:		A DIGAIL AND THE
DAY:	DAY:	22		HOWLAND
MONTH:	MONTH:	March	E WIN	Delta D
YEAR:	YEAR:	1862		A PROPERTY OF A PARTY
	AGE:		N 1/2 V TO	
YEARS: 77	MONTHS: 8	DAYS: 7	医骨髓 1	
GENDER:	F			
EPITAPH OR SCRIPT:	ABIGAIL / HOWL			
SCRIPT.	March, 22, 1862, / .	AE 77 y. 8 m. & 7 d.		
			Map / Marker ID:	QUA080
			Individual Plot ID:	
			GPS (wgs84-18N)	lat: N44° 3' 0.538" long: W75° 46' 27.464
			Cemetery:	Quaker, Slocum - Child, Rappell
EPITAPH OR			Context:	Contiguous
SCRIPT (CONT):			Plot Placement:	In Rows
			Grade Slope:	Negative
			Exposure:	Open
			Plot Accessories:	_
			General Comments:	-
MILITARY MARKE				
Marker Plot Type:				
Marker Description	n Headstone			
Family Plot ID:	-			
Family Plot Name:	:		Additional	
Associated Markers, IDs:	-		Information:	
(for this individual)			
Associated Individuals, IDs: (other individuals)			References:	

Marker ID: QUA080

(Page 2 of 2)

CU	LTURAL RESOURCES
ISION ORK	SECTION

	(TAGE Z OF Z)	C	ULTURAL RESOURCE
Abigail	FNV	PUBLIC WORKS VIRONMENTAL DIVISION	SECTION
Howland		ORT DRUM, NEW YORK	屋山直





(PAGE 1 OF 2)

FIRST NAME:				
MIDDLE NAME:				
LAST NAME:	C (Child ?)			这个人的一个人
MAIDEN NAME:				AND NOTED IN
BIRTH DA	TE:	EATH DATE:		。但是数据, 给了会。
DAY:	DAY:			
MONTH:	Month	:		
YEAR:	YEAR:			
	AGE:			
YEARS:	MONTHS:	Days:	AXX	THE PARTY OF THE P
GENDER:			安全不同的	
EPITAPH OR SCRIPT:	S. C.			
			Map / Marker ID:	QUA081
			Individual Plot ID:	QUA081
			GPS (wgs84-18N)	lat: N44° 3' 0.573" long: W75° 46' 27.440
			Cemetery:	Quaker, Slocum - Child, Rappell
EPITAPH OR			Context:	Contiguous
SCRIPT (CONT):			Plot Placement:	In Rows
			Grade Slope:	None
			Exposure:	Open
			Plot Accessories:	-
			General Comments:	Possible Footstone of Susan Child. Located 150cm East of QUA080
MILITARY MARKE				130cm East of QUA000
Marker Plot Type:				
Marker Descriptio	n Footstone			
Family Plot ID:	-			
Family Plot Name	:		Additional	
Associated Markers, IDs:	QUA086		Information:	
(for this individual				
Associated Individuals, IDs:			References:	
(other individuals)				

Marker ID: OUA081

	CULTURAL RESOURCES
PUBLIC WORKS RONMENTAL DIVISIO! RT DRUM, NEW YORK	SECTION

QUA001		(I AGE	Z OF Z)	C	ULTURAL RESOURCE
(01:11:2)]	PUBLIC WORKS ENVIRONMENTAL DIVISION FORT DRUM, NEW YORK	SECTION
(Child ?)				PORT DRUM, NEW TORK	国 国
	- AND PARKET				
		A Part of			
		The sales			
注意到於歐		T. T.			
		这么处态之			
	The own	为			
		一个一个一个一个一个一个一个一个一个一个一个一个一个一个一个一个一个一个一个			



(Page 1 of 2)

FIRST NAME: Lois MIDDLE NAME: LAST NAME: Child MAIDEN NAME: BIRTH DATE: DAY: 4 MONTH: December YEAR: YEARS: 83 MONTHS: DAYS: 15 GENDER: F EPITAPH OR SCRIPT: DIS, / wife of / JOSEPH CHILD, / Died / 12th mo. 4th, 1868, / Aged 83 yrs. 15 d's. Map / Marker ID: QUA082 Individual Plot ID: QUA082 GPS (wgs84-18N) lat: N44° 3' 0.644" long: W75° 46 Cemetery: Quaker, Slocum - Child, Rappell EPITAPH OR SCRIPT (CONT): EPITAPH OR SCRIPT (CONT): Tree Overhang Plot Accessories: -	
LAST NAME: MAIDEN NAME: BIRTH DATE: DAY: 4 MONTH: December YEAR: 1868 AGE: YEARS: 83 MONTHS: DAYS: 15 GENDER: EPITAPH OR SCRIPT: DAY: 4 MONTH: December YEAR: 1868 AGE: YEAR: 1868 AGE: YEAR: 1868 AGE: YEAR: 83 MONTHS: DAYS: 15 GENDER: F EPITAPH OR SCRIPT: Died / 12th mo. 4th, 1868, / Aged 83 yrs. 15 d's. Map / Marker ID: QUA082 Individual Plot ID: QUA082 GPS (wgs84-18N) lat: N44° 3' 0.644" long: W75° 46 Cemetery: Quaker, Slocum - Child, Rappell Context: Contiguous Plot Placement: In Rows Grade Slope: Negative Exposure: Tree Overhang	
MAIDEN NAME: BIRTH DATE: DAY: DAY: MONTH: DECEMBER YEAR: 1868 AGE: YEARS: 83 MONTHS: DAYS: 15 GENDER: F EPITAPH OR SCRIPT: LOIS, / wife of / JOSEPH CHILD, / Died / 12th mo. 4th, 1868, / Aged 83 yrs. 15 d's. Map / Marker ID: QUA082 Individual Plot ID: QUA082 GPS (wgs84-18N) lat: N44° 3' 0.644" long: W75° 46 Cemetery: Quaker, Slocum - Child, Rappell Context: Contiguous Plot Placement: In Rows Grade Slope: Negative Exposure: Tree Overhang	
BIRTH DATE: DAY: DAY: DAY: 4 MONTH: DEcember YEAR: YEAR: YEAR: YEAR: 1868 AGE: YEAR: YEAR: DAYS: 15 GENDER: F EPITAPH OR SCRIPT: Died / 12th mo. 4th, 1868, / Aged 83 yrs. 15 d's. Map / Marker ID: QUA082 Individual Plot ID: QUA082 GPS (wgs84-18N) Cemetery: Quaker, Slocum - Child, Rappell Context: Contiguous Plot Placement: In Rows Grade Slope: Negative Exposure: Tree Overhang	
DAY: MONTH: MONTH: December YEAR: YEAR: AGE: YEARS: B3 MONTHS: DAYS: 15 GENDER: F EPITAPH OR SCRIPT: Died / 12th mo. 4th, 1868, / Aged 83 yrs. 15 d's. Map / Marker ID: QUA082 Individual Plot ID: QUA082 GPS (wgs84-18N) lat: N44° 3' 0.644" long: W75° 46 Cemetery: Quaker, Slocum - Child, Rappell Context: Contiguous Plot Placement: In Rows Grade Slope: Negative Exposure: Tree Overhang	
MONTH: December YEAR: YEAR: 1868 AGE: YEARS: 83 MONTHS: DAYS: 15 GENDER: F EPITAPH OR SCRIPT: Died / 12th mo. 4th, 1868, / Aged 83 yrs. 15 d's. Map / Marker ID: QUA082 Individual Plot ID: QUA082 GPS (wgs84-18N) lat: N44° 3' 0.644" long: W75° 46 Cemetery: Quaker, Slocum - Child, Rappell Context: Contiguous Plot Placement: In Rows Grade Slope: Negative Exposure: Tree Overhang	
MONTH: December YEAR: YEAR: 1868 AGE: YEARS: 83 MONTHS: DAYS: 15 GENDER: F EPITAPH OR SCRIPT: Died / 12th mo. 4th, 1868, / Aged 83 yrs. 15 d's. Map / Marker ID: QUA082 Individual Plot ID: QUA082 GPS (wgs84-18N) lat: N44° 3' 0.644" long: W75° 46' Cemetery: Quaker, Slocum - Child, Rappell EPITAPH OR SCRIPT (CONT): EPITAPH OR SCRIPT (CONT): Tree Overhang	
YEARS: 83 MONTHS: DAYS: 15 GENDER: F EPITAPH OR SCRIPT: LOIS, / wife of / JOSEPH CHILD, / Died / 12th mo. 4th, 1868, / Aged 83 yrs. 15 d's. Map / Marker ID: QUA082 Individual Plot ID: QUA082 GPS (wgs84-18N) lat: N44° 3' 0.644" long: W75° 46 Cemetery: Quaker, Slocum - Child, Rappell Context: Contiguous Plot Placement: In Rows Grade Slope: Negative Exposure: Tree Overhang	
YEARS: 83 MONTHS: DAYS: 15 GENDER: F EPITAPH OR SCRIPT: LOIS, / wife of / JOSEPH CHILD, / Died / 12th mo. 4th, 1868, / Aged 83 yrs. 15 d's. Map / Marker ID: QUA082 Individual Plot ID: QUA082 GPS (wgs84-18N) lat: N44° 3' 0.644" long: W75° 46 Cemetery: Quaker, Slocum - Child, Rappell Context: Contiguous Plot Placement: In Rows Grade Slope: Negative Exposure: Tree Overhang	
GENDER: F EPITAPH OR SCRIPT: LOIS, / wife of / JOSEPH CHILD, / Died / 12th mo. 4th, 1868, / Aged 83 yrs. 15 d's. Map / Marker ID: QUA082 Individual Plot ID: QUA082 GPS (wgs84-18N) lat: N44° 3' 0.644" long: W75° 46 Cemetery: Quaker, Slocum - Child, Rappell Context: Contiguous Plot Placement: In Rows Grade Slope: Negative Exposure: Tree Overhang	
EPITAPH OR SCRIPT: LOIS, / wife of / JOSEPH CHILD, / Died / 12th mo. 4th, 1868, / Aged 83 yrs. 15 d's. Map / Marker ID: QUA082 Individual Plot ID: QUA082 GPS (wgs84-18N) lat: N44° 3' 0.644" long: W75° 46 Cemetery: Quaker, Slocum - Child, Rappell Context: Contiguous Plot Placement: In Rows Grade Slope: Negative Exposure: Tree Overhang	
Died / 12th mo. 4th, 1868, / Aged 83 yrs. 15 d's. Map / Marker ID: QUA082 Individual Plot ID: QUA082 GPS (wgs84-18N) lat: N44° 3' 0.644" long: W75° 46 Cemetery: Quaker, Slocum - Child, Rappell Context: Contiguous Plot Placement: In Rows Grade Slope: Negative Exposure: Tree Overhang	
Individual Plot ID: QUA082 GPS (wgs84-18N) lat: N44° 3' 0.644" long: W75° 46 Cemetery: Quaker, Slocum - Child, Rappell Context: Contiguous Plot Placement: In Rows Grade Slope: Negative Exposure: Tree Overhang	
GPS (wgs84-18N) lat: N44° 3' 0.644" long: W75° 46 Cemetery: Quaker, Slocum - Child, Rappell Context: Contiguous Plot Placement: In Rows Grade Slope: Negative Exposure: Tree Overhang	
Cemetery: Quaker, Slocum - Child, Rappell Context: Contiguous Plot Placement: In Rows Grade Slope: Negative Exposure: Tree Overhang	
EPITAPH OR SCRIPT (CONT): Context: Contiguous Plot Placement: In Rows Grade Slope: Negative Exposure: Tree Overhang	5' 27.386
SCRIPT (CONT): Plot Placement: In Rows Grade Slope: Negative Exposure: Tree Overhang	
Grade Slope: Negative Exposure: Tree Overhang	
Exposure: Tree Overhang	
Plot Accessories: -	
General Comments: -	
MILITARY MARKER -	
Marker Plot Type: Single	
Marker Description Headstone	
Family Plot ID: -	
Family Plot Name: Additional	
Associated QUA083 Markers, IDs: Information:	
(for this individual)	
Associated QUA084 References: (other individuals)	

Marker ID: QUA082 (PAGE 2 OF 2)

Lois


Child

CEMETERY INTEREST FORM

(PAGE 2 OF 2)

PUBLIC WORKS
ENVIRONMENTAL DIVISION
FORT DRUM, NEW YORK







P	UBLIC WORK		OF 2) ONMENTAL DIVI: NEW YORK	SION	
FIRST NAME:		DROW, I	ALW TORK		
MIDDLE NAME:					-
	Child				
MAIDEN NAME:					
BIRTH DAT	E:		TH DATE:		
DAY:		DAY:			1
MONTH:		MONTH:			
YEAR:		YEAR:			WINE.
Veres	AGE:		Dayo	<i>24</i> // • * *	
YEARS:	Months	5.	Days:		To the second
GENDER:					
EPITAPH OR SCRIPT:	L. C.				
				Map / Marker ID:	
				Individual Plot ID:	Q
				GPS (wgs84-18N)	lat
	<u> </u>			Cemetery:	Qu
EPITAPH OR SCRIPT (CONT):				Context:	Co
JUNITA (CONT).				Plot Placement:	In
				Grade Slope:	Ne
				Exposure:	Tre
				Plot Accessories:	-
Military Marker				General Comments:	-
Marker Plot Type:	Single				
Marker Description	Footstone				
Family Plot ID:	<u> </u>				
Family Plot Name:				Additional	
Associated Markers, IDs:	QUA082			Information:	
(for this individual)	,				
Associated				References:	
Individuals, IDs:					
(other individuals)					
(

Marker ID: QUA083 (Page 2 of 2)

CU	LTURAL RESOURCES
	SECTION
SION	量包含



Child	PUBLIC WORKS ENVIRONMENTAL DIVISION FORT DRUM, NEW YORK	SECTION



(PAGE 1 OF 2)

E PU			ONMENTAL DIVISIO NEW YORK	N	为一个人的人。 第一个人的人的人的人的人的人的人的人的人的人的人的人的人的人的人的人的人的人的人的
FIRST NAME: JO	oseph				
MIDDLE NAME:					不是些人
LAST NAME: C	hild				
MAIDEN NAME:					
BIRTH DATE	E:	DE.	ATH DATE:		
DAY:		Day:	10		
MONTH:		Монтн:	February	上级逐	
YEAR:		YEAR:	1863	业为之一	
	AGE:				
YEARS: 78	MONTH	5:	DAYS: 17		
GENDER:	M				
EPITAPH OR SCRIPT:	JOSEPH C 1863. / AE		DIED / 2M. 10D. 7d.		
				Map / Marker ID:	QUA084
				Individual Plot ID:	QUA084
				GPS (wgs84-18N)	lat: N44° 3' 0.665" long: W75° 46' 27.363
				Cemetery:	Quaker, Slocum - Child, Rappell
Epitaph or				Context:	Contiguous
SCRIPT (CONT):				Plot Placement:	In Rows
				Grade Slope:	Negative
				Exposure:	Open
				Plot Accessories:	-
				General Comments:	-
MILITARY MARKER	-				
Marker Plot Type:	Single				
Marker Description	Headstone	;			
Family Plot ID:	-				
Family Plot Name:				Additional	
Associated Markers, IDs:	QUA085			Information:	
(for this individual)					
Associated Individuals, IDs: (other individuals)	QUA082			References:	

Marker ID: QUA084	CEMETERY INTEREST FORM (PAGE 2 OF 2)		
Joseph Child		PUBLIC WORKS ENVIRONMENTAL DIVISIOI FORT DRUM, NEW YORK	







(PAGE 1 OF 2)

FIRST NAME:						
MIDDLE NAME:					Variable Co	编出各个人下 交
LAST NAME:	Child					
MAIDEN NAME:						
BIRTH DA	ATE:	DE	EATH DATE:	"大大"		
DAY:		DAY:		1		
MONTH:		Month			- 19	The State of the S
YEAR:		YEAR:				
		AGE:		一次人		
YEARS:	Moi	NTHS:	Days:	2	以	"一个"
GENDER:						
EPITAPH OR SCRIPT:	J. C.					
				Map / Marker ID:	QUA085	
				Individual Plot ID:	QUA085	
				GPS (wgs84-18N)	lat: N44° 3' 0.637	7" long: W75° 46' 27.293
				Cemetery:	Quaker, Slocum -	- Child, Rappell
EPITAPH OR				Context:	Contiguous	
SCRIPT (CONT):				Plot Placement:	In Rows	
				Grade Slope:	Negative	
				Exposure:	Open	
				Plot Accessories:	_	
				General Comments:	-	
MILITARY MARKE						
Marker Plot Type						
Marker Description	on Footst	tone				
Family Plot ID:	-					
Family Plot Name				Additional Information:		
Associated Markers, IDs:	QUA	084		information:		
(for this individua	nl)					
Associated Individuals, IDs:				References:		
(other individuals)					

Marker ID: QUA085 (PAGE 2 OF 2)







(Page 1 of 2)

喜四和		PUBLIC		KS, ENVIR RT DRUM,		FAL DIVISIO DRK	ON CONTRACTOR OF THE CONTRACTO		一个人	
FIRST NAM	IE:	Susan						1944		
MIDDLE NA	AME:							一 一	THE STATE OF THE S	
LAST NAMI	E:	Child					大多点式。			
MAIDEN NA	AME:							CHIEF THE		
BIRT	TH DA	TE:		DE	ATH DA	TE:		and day of the S		
Day:				DAY:	22		对于 从"大大"	The state of the state of	THE STATE OF	
MONTH:				Month:	Augus	t				
YEAR:				YEAR:	1855					
			AGE:	•						
YEARS:	28	Mo	HTNC	s: 4	Da	rs:	发热和炒		《 本》(1)	
GENDER:		F					1/2/2		引起上上加	
Epitaph of Script:	?	DIE	D THI	E / 22nd	day of the	6 CHILD, / ne 8th mo. /				
		1833) / Ag	ged 28 yrs	. & 4 m€).	Map / Marker ID:	QUA086		
							Individual Plot ID:	QUA086		
			GPS (wgs84-18N)	lat: N44° 3' 0.614" long: W75° 46' 27.530						
							Cemetery:	Quaker, Slocum - C	hild, Rappell	
Epitaph of	₹						Context:	Contiguous		
SCRIPT (CC							Plot Placement:	In Rows		
				Grade Slope:	None					
							Exposure:	Open		
							Plot Accessories:	-		
Military M	IVDKE	D					General Comments:		also located at the foot of	
			1.					this headstone, it bare	s conflicting initials.	
	Marker Plot Type: Single Marker Description Headstone									
	•	n Hea	astone	2						
Family Plot		-								
Family Plot	Name						Additional Information:			
Associated Markers, ID	s:	QUA	A 081							
(for this indi	ividual	1)								
Associated Individuals,	IDs:						References:			
(other indivi	iduals))								

CEMETERY INTEREST FORM

Marker ID: QUA086 (PAGE 2 OF 2)

PUBLIC WORKS
ENVIRONMENTAL DIVISION
FORT DRUM, NEW YORK

PORT DRUM, NEW YORK

SECTION
FORT DRUM, NEW YORK



(PAGE 1 OF 2)

FIRST NAME:						
MIDDLE NAME:				米里下水 型。		
LAST NAME:	C (Child ?)		A PARTY	A STATE OF THE STA		
MAIDEN NAME:						
BIRTH DA	ATE:	DEATH DATE:				
DAY:	Day					
MONTH:	Mont	H:	传承国家			
YEAR:	YEAF	R:				
YEARS:	AGE: MONTHS:	Days:				
GENDER:				经 与入学》及模点为		
EPITAPH OR SCRIPT:	L. C.		Mix	N TENERAL MA		
			Map / Marker ID:	QUA087		
			Individual Plot ID:	QUA087		
			GPS (wgs84-18N)	lat: N44° 3' 0.580" long: W75° 46' 27.457		
			Cemetery:	Quaker, Slocum - Child, Rappell		
EPITAPH OR			Context:	Contiguous		
SCRIPT (CONT):			Plot Placement:	In Rows		
			Grade Slope:	None		
			Exposure:	Open		
			Plot Accessories:	_		
NA NA			General Comments:	Although located at the foot of QUA086, the initials suggest association with QUA090 and		
MILITARY MARKE				possible relocation.		
Marker Plot Type						
Marker Description	on Footstone					
Family Plot ID:	-					
Family Plot Name			Additional Information:			
Associated Markers, IDs:	QUA090					
(for this individua	al)					
Associated Individuals, IDs:			References:			
(other individuals)					

Marker ID: QUA087

(PAGE 2 OF 2)

CU	LTURAL RESOURCES
	SECTION
ISION	屋200万名3
ORK	星

C	(CL:13)	2)
	(Child	5)

c (ciliu .)		



(Page 1 of 2)


三 自	·		FUI	KI DKUM,	NEW YORK	Sept. Charles		
FIRST NAM	1E:	Amos	2nd	[
MIDDLE NA	AME:							
LAST NAMI	E:	Child						
Maiden NA	AME:						A Voors	
BIRT	TH DA	TE:		DE.	ATH DATE:		THE SECOND	Noncent Management
Day:				DAY:	5	The second		
MONTH:				Month:	April			P In his part
YEAR:				YEAR:	1850			
			AGE.	•				
YEARS:	22	Mo	HTNC	is: 6	Days:			
GENDER:		M					To Name	
EPITAPH OF SCRIPT:	7	NAN	NCY (CHILD /	of / MOSES & DIED THE / 5th.			
			of the & 6m		/ 1850 / Aged 22	Map / Marker ID:	QUA088	
						Individual Plot ID:	QUA088	
						GPS (wgs84-18N)	lat: N44° 3' 0.650"	long: W75° 46′ 27.503
						Cemetery:	Quaker, Slocum - Child, Rappell	
Ерітарн оғ	7					Context:	Contiguous	
SCRIPT (CC	ONT):					Plot Placement:	In Rows	
						Grade Slope:	None	
						Exposure:	Open	
						Plot Accessories:	Flag	
						General Comments:	-	
Military M			-					
Marker Plot								
Marker Desc		n Head	dstone	e				
Family Plot		-						
Family Plot	Name	:				Additional		
Associated Markers, ID	s:	QUA	A 089			Information:		
(for this indi	ividua	1)						
Associated Individuals,	IDs:	QUA	A 090,	QUA091	, QUA092, QUA093	References:		
(other indivi	iduals))						

Marker ID: QUA088

(Page 2 of 2)

Amos 2nd	PUBLIC WORKS ENVIRONMENTAL DI	
Child	FORT DRUM, NEW Y	








(PAGE 1 OF 2)

PI	JBLIC WORKS, ENVIRO FORT DRUM, N			
FIRST NAME:			$\Sigma = 0$	
MIDDLE NAME:			Test.	
LAST NAME: C	hild			
MAIDEN NAME:				
BIRTH DATE	DEA	TH DATE:	V	
DAY:	DAY:			
MONTH:	MONTH:		× 1	
YEAR:	YEAR:			
	AGE:			
YEARS:	MONTHS:	DAYS:	2 1900	
GENDER:				
EPITAPH OR SCRIPT:	A. C.			
			Map / Marker ID:	QUA089
			Individual Plot ID:	QUA089
			GPS (wgs84-18N)	lat: N44° 3' 0.624" long: W75° 46' 27.432
			Cemetery:	Quaker, Slocum - Child, Rappell
EPITAPH OR			Context:	Contiguous
SCRIPT (CONT):			Plot Placement:	In Rows
			Grade Slope:	None
			Exposure:	Open
			Plot Accessories:	-
			General Comments:	-
MILITARY MARKER				
Marker Plot Type:	Single			
Marker Description	Footstone			
Family Plot ID:	-			
Family Plot Name:			Additional Information:	
Associated Markers, IDs:	QUA088		information.	
(for this individual)				
Associated Individuals, IDs:			References:	
(other individuals)				

Marker ID: QUA089 (PAGE 2 OF 2)







(Page 1 of 2)

国	FORT DRUM,	NEW YORK	1 5 7	The State of the S		
FIRST NAME:	Lydia			7.9		
MIDDLE NAME:			×1/1	1.7-4-6		
LAST NAME:	Child			and the state of t		
MAIDEN NAME:			160 m	Moses snangy hung so		
BIRTH DAT	TE: DE	ATH DATE:		The Table 1		
DAY:	DAY:	8				
MONTH:	Month:	May	X 3	Crimina of the surprise		
YEAR:	YEAR:	1832	No F			
	AGE:					
YEARS: 14	MONTHS: 10	DAYS:		COLOR DE LA COLOR		
GENDER:	F					
EPITAPH OR SCRIPT:	LYDIA / daughter NANCY CHILD /	DIED THE / 8th.				
	Day of the 5th mo. yrs & 10 mos.	/ 1832 / Aged 14	Map / Marker ID:	QUA090		
	,		Individual Plot ID:	QUA090		
			GPS (wgs84-18N)	lat: N44° 3' 0.686" long: W75° 46' 27.468		
			Cemetery:	Quaker, Slocum - Child, Rappell		
EPITAPH OR			Context:	Contiguous		
SCRIPT (CONT):			Plot Placement:	In Rows		
			Grade Slope:	None		
			Exposure:	Tree Overhang		
			Plot Accessories:	-		
			General Comments:	QUA087 may be the associated footstone, given initials (see QUA087).		
Military Marker	2 _			given initials (see QU/1007).		
Marker Plot Type:	Single					
Marker Description	Headstone					
Family Plot ID:	-					
Family Plot Name:			Additional			
Associated Markers, IDs:	QUA087		Information:			
(for this individual))					
Associated (Individuals, IDs:	QUA088, QUA091	, QUA092, QUA093	References:			

Marker ID: QUA090

(Page 2 of 2)

PUBLIC WORKS
ENVIRONMENTAL DIVISION
FORT DRUM, NEW YORK

CU	LTURAL RESOURCES
SION RK	SECTION

Lydia	PUBLIC WORKS ENVIRONMENTAL DIVISION FORT DRUM, NEW YORK
Child	FORT DRUM, NEW YORK



(Page 1 of 2)

		1.01	CI DICOM,	NEW TORK			ALCOHOL: NO SECTION OF THE PARTY OF THE PART	the same of the sa	7 1
FIRST NAME:	Amo	S					TATE OF THE PARTY	11 2 3	
MIDDLE NAME:									
LAST NAME:	Chilo	1				-	O Con		
MAIDEN NAME:							JOSES & NAM	LEV CHILD	
BIRTH DA	4 <i>TE:</i>		DE	ATH DATE:			Dien -	1315	
DAY:	'		DAY:	13			3 He day of t	he 9th mo	6
MONTH:			Монтн:	September			182		
YEAR:			YEAR:	1826			Jan 217 118	111	
		AGE:							A.
YEARS: 11	M	IONTH:	s: 2	Days:					
GENDER:	M								
EPITAPH OR SCRIPT:	СН	ILD / 1	DIED ŤH	MOSES & N. E / 13th day	of the		Mark Market	任了这	
	9th.	9th. mo. / 1826 / Aged 11 yrs. & 2 mo.				Map / Marker ID:	QUA091		
						Individual Plot ID:	QUA091		
						GPS (wgs84-18N)	lat: N44° 3' 0.721"	long: W75° 46' 27.	.439
						Cemetery:	Quaker, Slocum - Child, Rappell		
						Context:	Contiguous		
Epitaph or Script (Cont):						Plot Placement:	In Rows		
						Grade Slope:	None		
						Exposure:	Tree Overhang		
						Plot Accessories:	-		
						General Comments:	-		
Military Marke	ER -								
Marker Plot Type	e: Sin	gle							
Marker Description	on Hea	adstone	;						
Family Plot ID:	-								
Family Plot Name	e:					Additional			
Associated Markers, IDs:	QU	QUA100				Information:			
for this individua	al)								
Associated Individuals, IDs:	QU	A088,	QUA090	, QUA092, (QUA093	References:			
other individuals	s)								

Marker ID: QUA091

Amos

(Page 2 of 2)

PUBLIC WORKS	
ENVIRONMENTAL DIVISIO	N
FORT DRUM, NEW YORK	



Child	FORT DRUM, NEW YORK



CEMETERY INTEREST

是一位	Ē		FOF	RT DRUM,	NEW YORK			
FIRST NAM	IE:	Nancy						W. WILLIAM
Middle N <i>a</i>	AME:						7-9	
Last Nami	E:	Child						THE STATE OF THE PARTY OF THE P
MAIDEN NA	AME:							
BIRT	TH DA	TE:		DE.	ATH DATE:		10 m	The state of the Man A
Day:				Day:	29		64	A CONTRACT OF
MONTH:				Month:	May			
YEAR:				YEAR:	1850			
			AGE:					
YEARS:	55	Mo	HTNC	S:	Days:	28	7	
GENDER:		F						
EPITAPH OF SCRIPT:	?	DIEI	O THE	E / 29th.	/ MOSES C day of the 5			一个一个一个一个一个一个一个一个一个一个一个一个一个一个一个一个一个一个一个
		1850	/ Ag	ed 55 yrs	. & 28 days		Map / Marker ID:	QUA092
							Individual Plot ID:	QUA092
							GPS (wgs84-18N)	lat: N44° 3' 0.762" long: W75° 46' 27.406
							Cemetery:	Quaker, Slocum - Child, Rappell
EPITAPH OF	₹						Context:	Contiguous
SCRIPT (CC	ONT):						Plot Placement:	In Rows
							Grade Slope:	None
							Exposure:	Tree Overhang
							Plot Accessories:	-
							General Comments:	-
Military M								
Marker Plot	Type:	Sing	le					
Marker Desc	eription	n Head	dstone	2				
Family Plot	ID:	-						
Family Plot	Name	:					Additional	
Associated Markers, ID	s:	-					Information:	
for this indi	vidual)						
Associated ndividuals,	IDs:	QUA	A088,	QUA090), QUA091,	QUA093	References:	
other indivi	duals)							


Marker ID: QUA092

(Page 2 of 2)

PUBLIC WORKS
ENVIRONMENTAL DIVISION
FORT DRIIM NEW YORK



Nancy	
Child	





(Page 1 of 2)


量公司	PUBLIC WORKS FORT		ONMENTAL I NEW YORK	DIVISION				
FIRST NAME:	Moses				2 3	HALADER S	ed and the first	N.E. Free
MIDDLE NAME:						Dust	April 1	
LAST NAME:	Child				美沙 特	Principality	er of an	
MAIDEN NAME:						130		
BIRTH DA	TE:	DEA	ATH DATE:		T	78	VTS.	
DAY:		Day:	10					
MONTH:	M	MONTH:	July					
YEAR:		YEAR:	1867					
	AGE:					7		1
YEARS: 78	MONTHS:	•	Days:					N.
GENDER:	M							
EPITAPH OR SCRIPT:	MOSES CH of 7, m / 18			0, day		Nys.		
					Map / Marker ID:	QUA093		
					Individual Plot ID:	QUA093		
					GPS (wgs84-18N)	lat: N44° 3' 0.801"	long: W75° 46	5' 27.371
					Cemetery:	Quaker, Slocum - Ch	ild, Rappell	
Epitaph or					Context:	Contiguous		
SCRIPT (CONT):					Plot Placement:	In Rows		
					Grade Slope:	None		
					Exposure:	Tree Overhang		
					Plot Accessories:	Flag		
					General Comments:	_		
Military Marke	R (flag)							
Marker Plot Type	Single							
Marker Description	n Headstone							
Family Plot ID:	-							
Family Plot Name	×				Additional			
Associated Markers, IDs:	-				Information:			
for this individua	1)							
Associated Individuals, IDs: (other individuals)	QUA088, Q	QUA090,	, QUA091, (QYA092	References:			

Marker ID: QUA093

(PAGE 2 OF 2)

	星
	CULTURAL RESOURCES
PUBLIC WORKS	SECTION
ENVIRONMENTAL DIVISIO	N ESTAGE
FORT DRUM, NEW YORK	

Moses	





(PAGE 1 OF 2)

FIRST NAME:	Sa	mue	el					
MIDDLE NAME:						一个大学		
LAST NAME:	Ch	Child						
MAIDEN NAME:					第二人的			
BIRTH D	DATE:			DEA	ATH DATE:		以下,不会的人工工 工	
DAY:				Day:	19			
MONTH:			N	MONTH:	December	Without the Control	一种工作	
YEAR:				YEAR:	1862	三。当到四	M TO PERSONAL PROPERTY OF THE PERSONAL PROPERT	
		P	AGE:				Di Ginebu A	
YEARS: 79		Мо	NTHS	6: 6	Days: 5			
GENDER:	ľ	M						
EPITAPH OR SCRIPT:				CHILD / 79 y. 6m	DIED / 12 M. 19 D . 5d.			
						Map / Marker ID:	QUA094	
						Individual Plot ID:	QUA094	
						GPS (wgs84-18N)	lat: N44° 3' 0.675" long: W75° 46' 27.635	
						Cemetery:	Quaker, Slocum - Child, Rappell	
EPITAPH OR						Context:	Contiguous	
SCRIPT (CONT)	:					Plot Placement:	In Rows	
						Grade Slope:	None	
						Exposure:	Tree Overhang	
						Plot Accessories:	-	
						General Comments:	Son of Joseph Child, According to personal correspondence with Ralph G. Child, August	
MILITARY MARK							14, 1992. (On File, see photos)	
Marker Plot Typ	e: S	Single	e					
Marker Descript	ion I	Heads	stone					
Family Plot ID:	-	•						
Family Plot Nan	ne:					Additional		
Associated Markers, IDs:	(QUA	095			Information:		
(for this individu	ial)							
Associated Individuals, IDs: (other individual		QUA	096			References:		

Marker ID: QUA094

(PAGE 2 OF 2)

CUI	TURAL RESOURCES
CION	SECTION

August 14, 1992

Samuel

Child

PUBLIC WORKS ENVIRONMENTAL DIVISION FORT DRUM, NEW YORK



Towns of the last

Officer in Charge Dept. Engineering & Housing (DEH) First St. & Utility Camp Drum Watertown, NY 13603

Dear Sir,

On August 2 my wife and I had the exciting experience of visiting Camp Drum and finding the old Quaker Hill cemetery on the corner of Memorial Drive and Fourth St. It is here that I found the graves of my direct line ancestors: Joseph Child, unmarked sites (d. 2/24/1829) and his family as well as Samuel, his son (d. 12/18/1862) for whom a well preserved stone still stands. In addition addition there are numerous other family rel-atives there.

As you may know Joseph Child, my great grandfather, came from Plumstead, PA in 1803 to buy land fromCount LeRay de Chaumont and to settle the area formerly known as LeRay-sville. It was Joseph who gave the land for the cemetery.

As a result of my geneological searches I have pretty good data on Joseph and his line direct to me and going back from Joseph whose great grandfather, Henry, came to

good data on Joseph and his line direct to me and going back from Joseph whose great grandfather, Henry, came to the new world in 1683 from England buying land from William Penn. I run into a blank with William Child (born 1572) of Amersham, England, a brewer and Henry's grandfather, eleven generations back from me.

If any of this is of any interest to you I'd be glad to supply details for your files.

Most importantly I'd like to commend and thank you for the careful care of the cemetery. It was most gratifying to find it so well taken care of and preserved.

Incidently in our searches at Camp Drum we first visited the LeRay mansion and got to talk to Brig. General Partner, resident of the LeRay mansion's caretakers cottage adjacent. General Partnerwas most intorested in the old

adjacent. General Partnerwas most intorested in the old history of the area and provided me with your departmental designation and the leads which enabled me to find the Quaker Hill cemetery.
Again my grateful Thanks.

Respectfully yours, Ralph C. Johild

432 Ehrhardt Road Pearl River, MY 10965



(PAGE 1 OF 2)

FIRST NAME:					
MIDDLE NAME:					
LAST NAME:	Child				
MAIDEN NAME:				企图	
BIRTH DA	ATE:	DEA	ATH DATE:		
DAY:		Day:			
MONTH:		MONTH:			
YEAR:		YEAR:			
Verse		AGE:	Divisi	7 1 A 1	
YEARS:	IVIC	ONTHS:	Days:		
GENDER:					
EPITAPH OR SCRIPT:	(non	ne / illegible)			
				Map / Marker ID:	QUA095
				Individual Plot ID:	QUA095
				GPS (wgs84-18N)	lat: N44° 3' 0.646" long: W75° 46' 27.561
				Cemetery:	Quaker, Slocum - Child, Rappell
EPITAPH OR				Context:	Contiguous
SCRIPT (CONT):				Plot Placement:	In Rows
				Grade Slope:	None
				Exposure:	Tree Overhang
				Plot Accessories:	-
				General Comments:	-
MILITARY MARKE					
Marker Plot Type					
Marker Description	on Foot	stone			
Family Plot ID:	-				
Family Plot Name				Additional Information:	
Associated Markers, IDs:	QUA	A094		information.	
(for this individua	al)				
Associated Individuals, IDs:				References:	
(other individuals	s)				

Marker ID: QUA095 (Page 2 of 2)

			三人士
ırker ID:	QUA095	(Page 2 of 2)	CULTURAL RESOURCES
		PUBLIC WOR ENVIRONMENTAL	
ild		FORT DRUM, NEV	- C





(PAGE 1 OF 2)

FIRST NAME:	Joseph			
MIDDLE NAME:				美国教育
LAST NAME:	Child			
MAIDEN NAME:				美国人的
BIRTH DA	TE: DE	ATH DATE:		
DAY:	DAY:	24		
MONTH:	MONTH:	February	W XX	A SECURITY OF SECURITY
YEAR:	YEAR:	1829		
	AGE:			
YEARS:	MONTHS:	DAYS:		CHARLES AND
GENDER:	M			
EPITAPH OR SCRIPT:	(none)			
			Map / Marker ID:	QUA096
			Individual Plot ID:	QUA096
			GPS (wgs84-18N)	lat: N44° 3' 0.734" long: W75° 46' 27.588
			Cemetery:	Quaker, Slocum - Child, Rappell
EPITAPH OR			Context:	Contiguous
SCRIPT (CONT):			Plot Placement:	In Rows
			Grade Slope:	None
			Exposure:	Tree Overhang
			Plot Accessories:	-
			General Comments:	Possibly the location of Joseph Child or family, due to personal correspondence from Ralph G.
MILITARY MARKEI	R _			Child, dated August 14, 1992. (On file, see photos)
Marker Plot Type:	(Unknown)			
Marker Description	n Headstone			
Family Plot ID:	-			
Family Plot Name	:		Additional	Joseph Child came from Plumstead, PA in
Associated Markers, IDs:	-		Information:	1803, purchaced land from LeRay de Chaumont in Historic LeRaysville. He donated the land for this very Cemetery. Great
(for this individual				grandson of Henry (from England, 1683). Great(x3) grandson of William (b.1572 Amersham. Eng.)
Associated Individuals, IDs:	QUA094		References:	Personal correspondence from Ralph G. Child, August 14, 1992 (on file, see photo)
(other individuals)				

Marker ID:	QUA096

Joseph

Child

(PAGE 2 OF 2)

C	ULTURAL
BLIC WORKS	SEC
MENTAL DIVISION	昌分
RUM, NEW YORK	屋包

PUBLIC WORKS
ENVIRONMENTAL DIVISION
FORT DRUM, NEW YORK

RESOURCES With a co CTION

August 14, 1992

Officer in Charge Dept. Engineering & Housing (DEH) First St. & Utility Camp Drum Watertown, NY 13603

Dear Sir,

On August 2 my wife and I had the exciting experience of visiting Camp Drum and finding the old Quaker Hill cemetery on the corner of Memorial Drive and Fourth St. It is here that I found the graves of my direct line ancestors: Joseph Child, unmarked sites (d. 2/24/1829) and his family as well as Samuel, his son (d. 12/18/1862) for whom a well preserved stone still stands. In addition addition there are numerous other family rel-atives there.

As you may know Joseph Child, my great grandfather, came from Flumstead, PA in 1803 to buy land fromCount LeRay de Chaumont and to settle the area formerly known as LeRay-sville. It was Joseph who gave the land for the cemetery.

As a result of my geneological searches I have pretty good data on Joseph and his line direct to me and going back from Joseph whose great grandfather, Henry, came to

good data on Joseph and his line direct to me and going back from Joseph whose great grandfather, Henry, came to the new world in 1683 from England buying land from William Penn. I run into a blank with William Child (born 1572) of Amersham, England, a brewer and Henry's grandfather, eleven generations back from me.

If any of this is of any interest to you I'd be glad to supply details for your files.

Most importantly I'd like to commend and thank you for the careful care of the cemetery. It was most gratifying to find it so well taken care of and preserved.

Incidently in our searches at Camp Drum we first visited the LeRay mansion and got to talk to Brig. General Partner, resident of the LeRay mansion's caretakers cottage adjacent. General Partnerwas most intorested in the old

adjacent. General Partnerwas most intorested in the old history of the area and provided me with your departmental designation and the leads which enabled me to find the Quaker Hill cemetery.
Again my grateful Thanks.

Respectfully yours, Ralph C. Johild

432 Ehrhardt Road Pearl River, MY 10965



(PAGE 1 OF 2)

FIRST NAME:	(Unkı	nown)			
MIDDLE NAME:					
LAST NAME:	(Unkı	nown)			
MAIDEN NAME:				3	
BIRTH D	PATE:	D	EATH DATE:		
DAY:		DAY:			
MONTH:		MONTH	I:		
YEAR:		YEAR:			
YEARS:		AGE: ONTHS:	Days:		
GENDER:					
EPITAPH OR SCRIPT:	(non	ne)			
				Map / Marker ID:	QUA097
				Individual Plot ID:	QUA097
				GPS (wgs84-18N)	lat: N44° 3' 0.687" long: W75° 46' 27.742
				Cemetery:	Quaker, Slocum - Child, Rappell
EPITAPH OR				Context:	Contiguous
SCRIPT (CONT):				Plot Placement:	In Rows
				Grade Slope:	None
				Exposure:	Open
				Plot Accessories:	-
				General Comments:	Recorded due to previous mapping.
MILITARY MARK					
Marker Plot Typ		known)			
Marker Descripti	ion (Unk	known)			
Family Plot ID:	-				
Family Plot Nam	ne:			Additional Information:	
Associated Markers, IDs:	-			information.	
(for this individu	al)				
Associated Individuals, IDs:				References:	
(other individual	s)				

Marker ID: QUA097

(Page 2 of 2)

PUBLIC WORKS
ENVIRONMENTAL DIVISION
FORT DRIM NEW YORK



(Unknown)	
-----------	--

(Unknown)



(PAGE 1 OF 2)

FIRST NAME:	(Unknown)			
MIDDLE NAME:				
LAST NAME:	(Unknown)			A STANKEY OF A
MAIDEN NAME:				
BIRTH DA	TE: DEA	ATH DATE:	不為於主義人	
DAY:	Day:			
MONTH:	Month:		The self	
YEAR:	YEAR:			
	AGE:			
YEARS:	MONTHS:	Days:		AL SATE SINGLES NO
GENDER:				
EPITAPH OR SCRIPT:	(none)			
			Map / Marker ID:	QUA098
			Individual Plot ID:	QUA098
			GPS (wgs84-18N)	lat: N44° 3' 0.715" long: W75° 46' 27.711
			Cemetery:	Quaker, Slocum - Child, Rappell
EPITAPH OR			Context:	Contiguous
SCRIPT (CONT):			Plot Placement:	In Rows
			Grade Slope:	None
			Exposure:	Open
			Plot Accessories:	-
			General Comments:	Possible footstone located 25cm NW of QUA094 (discerned from images).
MILITARY MARKE				QUAU74 (discerned from images).
Marker Plot Type				
Marker Description	on (Unknown)			
Family Plot ID:	-			
Family Plot Name	»:		Additional Information:	
Associated Markers, IDs:	-		miorination:	
(for this individua	1)			
Associated Individuals, IDs:			References:	
(other individuals)			

	CEMETERY INTERES		屋。量
Marker ID: QUA098	(PAGE 2 OF 2)	CU	LTURAL RESOURCES
(Unknown)		PUBLIC WORKS ENVIRONMENTAL DIVISION	SECTION
(Unknown)		FORT DRUM, NEW YORK	層面層



	PUBLIC WORKS, I			DIVISION		
FIRST NAME:	D					n commune :
MIDDLE NAME:					1-3	different control of the
LAST NAME:	Gardner				12/90	STAD TO SEE
MAIDEN NAME:						
BIRTH DA	ATE:	DEA	TH DATE:			
Day:		AY:				
MONTH:	Мо	NTH:				
YEAR:	YE	EAR:				
	AGE:					
YEARS: 76	MONTHS:		DAYS:			
GENDER:						
EPITAPH OR SCRIPT:	D. GARDNEF	R / AE.	. 76			
					Map / Marker ID:	QUA099
					Individual Plot ID:	QUA099
					GPS (wgs84-18N)	lat: N44° 3' 0.908" long: W75° 46' 27.666
					Cemetery:	Quaker, Slocum - Child, Rappell
EPITAPH OR					Context:	Contiguous
SCRIPT (CONT):					Plot Placement:	In Rows
					Grade Slope:	None
					Exposure:	Tree Overhang and Encroaching Vegetation
					Plot Accessories:	Flag
					General Comments:	-
MILITARY MARKE	('0)					
Marker Plot Type						
Marker Description	n Headstone					
Family Plot ID:	-					
Family Plot Name	e:				Additional	
Associated Markers, IDs:	-				Information:	
for this individua	11)					
Associated ndividuals, IDs:					References:	
other individuals)					

	_	CEMETERT INTERE
Marker ID:	QUA099	(Page 2 of 2

PAGE 2 OF 2)









(PAGE 1 OF 2)

FIRST NAME:					
MIDDLE NAME:				A SEASON	
LAST NAME:	Child			16/24-20	
MAIDEN NAME:					
BIRTH D	ATE:	Di	EATH DATE:		
DAY:		DAY:			
MONTH:		MONTH:			
YEAR:		YEAR:			
YEARS:	Mo	AGE: ONTHS:	Days:	C3	
GENDER:					
EPITAPH OR SCRIPT:	(nor	ne / illegible)			
				Map / Marker ID:	QUA100
				Individual Plot ID:	QUA100
				GPS (wgs84-18N)	lat: N44° 3' 0.696" long: W75° 46' 27.379
				Cemetery:	Quaker, Slocum - Child, Rappell
EPITAPH OR				Context:	Contiguous
SCRIPT (CONT):				Plot Placement:	In Rows
				Grade Slope:	None
				Exposure:	Tree Overhang
				Plot Accessories:	_
				General Comments:	-
MILITARY MARK					
Marker Plot Type		Single			
Marker Description Footstone		tstone			
Family Plot ID:					
Family Plot Name:				Additional Information:	
Associated Markers, IDs:	QUA	QUA091		information.	
(for this individu	al)				
Associated Individuals, IDs:				References:	
(other individual	s)				

Marker ID: QUA100 (Page 2 of 2)

PUBLIC WORKS



ENVIRONMENTAL DIVISION FORT DRUM, NEW YORK Child